

Agenda for a meeting of the Onewhero-Tuakau Community Board to be held via Audio Visual Conference on **TUESDAY**, **26 APRIL 2022** commencing at **6.00pm**.

Information and recommendations are included in the reports to assist the Board in the decision-making process and may not constitute Council's decision or policy until considered by the Board.

I. APOLOGIES AND LEAVE OF ABSENCE

2. CONFIRMATION OF STATUS OF AGENDA

3. <u>DISCLOSURES OF INTEREST</u>

The register of interests is no longer included on agendas; however, members still have a duty to disclose any interests under this item.

4. **CONFIRMATION OF MINUTES**

Meeting held on Tuesday, 15 March 2022.

5. PUBLIC FORUM

6. REPORTS

| 6. I | Police Update | Verbal |
|----------|--|--------|
| 6.2 | Road Naming Report: Subdivision 0072/21 Create Developments Ltd, 666 Onewhero-Tuakau Bridge Rd, Onewhero - Proposed Road Name List | 15 |
| 6.3 | Road Naming Report: Subdivision 0003/19 19 Dominion Road, Tuakau, Proposed Road Name List | 22 |
| 6.4 | Works, Actions & Issues Report: Status of Items | 30 |
| 6.5 | Discretionary Fund Report | 43 |
| 6.6 | Third Quarter Service Request Report to 31 March 2022 | 45 |
| 6.7 | Waikato District Council Executive Update | Verbal |
| 6.8 | Chairperson's Report | Verbal |
| 6.9 | Councillors' Report | Verbal |
| 6.10 | Community Board Members' Report | Verbal |
| . | | |

I

GJ Ion

CHIEF EXECUTIVE



Open - Information only

To Onewhero-Tuakau Community Board Report title Confirmation of Minutes

Purpose of the report Te Take moo te puurongo

To confirm the minutes for the meeting of the Onewhero-Tuakau Community Board held on Tuesday, 15 March 2022.

2. Staff recommendations Tuutohu-aa-kaimahi

THAT the minutes for the meeting of the Onewhero-Tuakau Community Board held on Tuesday, 15 March 2022 be confirmed as a true and correct record.

3. Attachments Ngaa taapirihanga

Attachment 1 – OTCB Minutes, Tuesday, 15 March 2022.

| Date: | 26 April 2022 |
|---|------------------------------|
| Report Author: | Grace Shaw Democracy Advisor |
| Authorised by: Gaylene Kanawa Democracy Team Leader | |



Minutes: 15 March 2022

Minutes for a meeting of the Onewhero-Tuakau Community Board (OTCB) held via Audio Visual Conference on **TUESDAY**, **15 MARCH 2022** commencing at **6.00pm**.

Present:

Ms C Conroy (Chairperson) Cr CA Eyre Cr J Church Cr SL Henderson

Mr S Jackson

Mr JA Lovatt

Mr VL Reeve

Mrs Bl Watson

Attending:

Sergeant Noel Foster (NZ Police)

Pamela Storey (Waikato Regional Council)

Ms Jenni Wild (NZTA)

Mr Prasad Tala (NZTA)

Mr Chris Smith (NZTA)

Ms Jenny Scott (NZTA)

Ms Tracey Thompson (Member of the public)

Mrs S O'Gorman (General Manager Customer Support)

Ms G Shaw (Democracy Advisor)

APOLOGIES AND LEAVE OF ABSENCE

Resolved: (Ms Conroy/Mr Jackson)

THAT the Onewhero-Tuakau Community Board accepts the apology for non-attendance from Ms K Ngataki.

CARRIED OTCB2203/01

I

CONFIRMATION OF STATUS OF AGENDA ITEMS

Resolved: (Ms Conroy/Cr Eyre)

THAT:

- a) the agenda for the meeting of the Onewhero-Tuakau Community Board held on Tuesday, 15 March 2022 be confirmed, with all items therein being considered in open meeting; and
- b) all reports be received.

CARRIED OTCB2203/02

DISCLOSURES OF INTEREST

There were no disclosures of interest.

CONFIRMATION OF MINUTES

Resolved: (Ms Conroy/Mrs Watson)

THAT the minutes of the meeting for the Onewhero-Tuakau Community Board held on Tuesday, I February 2022 be confirmed as a true and correct record, subject to the following amendment:

Page 5 (Action for the Tuakau Aquatic Centre to be changed from Cr Eyreb to Mrs Conroy).

CARRIED OTCB2203/03

REPORTS

NZ Police Update Agenda Item 6.1

Sergeant Noel Foster provided the Board with the following update:

- The Police are aware of concerns circulating on social media regarding speeding cars and traffic enforcement in the area. As a result, three officers have been deployed to monitor speeding outside of schools (Harrisville School and Buckland School).
- Sergeant Foster acknowledged the importance of community cooperation and noted that community reporting and advice can be a valuable resource for Police
- Mr Reeve noted that high speed Police chases in Tuakau can be dangerous to nearby pedestrians and drivers. He asked if this activity was always necessary. As a result, Sergeant Foster would raise this matter with the appropriate policing section.
- Otaheite Road in Pukekawa is a road of concern (regarding the activity of some residents) and there appears to be a fear-based reluctance amongst neighbouring residents to raise the matter with Police. Sergeant Foster advised that the matter is currently being addressed by Police.
- The Police are experiencing staffing issues in Tuakau as a result of COVID-19 and problems with sourcing staff willing to work in the area.
- Low staffing numbers reflect on local Police visibility.
- Cr Eyre noted that the Waikato District Council's most recent review of the Public Places By-law has prohibited the congregation of light vehicles around problematic areas where boy racers are likely to meet up during the night/early hours of the morning (causing disruption to the community). Cr Eyre enquired what Sergeant Foster's thoughts were around this development. Sergeant Foster responded that similar action worked successfully in East Tamaki and speculated that most communities would welcome any action to deter these kinds of congregations.
- Cr Eyre raised a point that rural crime (e.g., vandalism to road signs) is on the increase, and is largely going unreported. Cr Eyre requested it be noted that Council investigate Onewhero village as a hot spot that may require additional surveillance cameras in the future.
- Crime trends are on the rise in the Tuakau area involving juveniles stealing cars and undertaking ram raids. The offenders are aged between 12-14 years. It appears to be a Counties Manukau district-wide problem.
- Concern that increasing petrol costs could result in associated petry crimes (e.g. attempts to steal petrol).

ACTION: Council to investigate installation of additional surveillance cameras in Onewhero Village.

Works, Actions & Issues Report: Status of Items March 2022 Agenda Item 6.2

The report was received [OTCB2203/01 refers] and the following discussion was held:

- 1. <u>Lighting at Port Waikato</u>
- The report is not yet available.

ACTION: Staff to advise when the report will be available and provide a verbal update at the next meeting.

- 2. George Street/Buckland Road corner
- There were no further updates to the item.

ACTION: Item to remain on the report until completed.

- 3. <u>Speed Bend on Jellicoe Avenue, Tuakau to be installed</u>
- Mr Reeve reported that there had been no opportunity to take this further due to time constraints and the impact of COVID-19.
- Mr Reeve will log a service request into the system (with supporting information he has collected, proposed solutions and diagrams of suggested solutions) regarding this issue, requesting that a narrow strip of divider be installed to divide the lanes, but still leave access into the village.

ACTION: A service request is to be logged into the system by Mr Reeve.

4. Tuakau Pool Upgrade Project

- The Chair and Mr Jackson met with the Tuakau Pool Upgrade Project team on 21 February 2022 to discuss the upgrade of the aquatic centre's public entranceway.
- The Chair would circulate further information to Board members once received and would propose a future on-site meeting to view the proposals around the entranceway.
- The work is progressing, however it had been affected by the COVID-19 outbreak.

ACTION: Chair to circulate further information to Board members and propose a future on-site meeting with members to view the proposals.

5. Review of Community Board Charter

• Item is parked pending the upcoming 2022 elections, therefore there is no change to this item.

ACTION: This item is parked pending elections.

6. Tuakau Youth Centre Building Project

- The Community Led Development Advisor (Mr Jason Marconi) would be meeting with the Tuakau Youth Centre Committee on Monday, 21 March 2022 to discuss plans and funding requirements.
- A verbal update will be provided at the next meeting.

ACTION: Community Led Development Advisor to meet with the Tuakau Youth Centre Committee to discuss plans and funding requirements.

ACTION: Community Led Development Advisor to provide a verbal update at the next OTCB meeting.

7. Rubbish in the Tuakau CBD

- Cushman & Wakefield would be conducting a litter bin audit of the district, covering
 where the bins are situated, the contractors emptying them and a condition assessment
 of the bins to prioritise a programme for replacement.
- Cr Eyre enquired if this work would examine requirements for additional bins (not just replacement and maintenance of existing bins). The General Manager Customer Support would investigate this matter.
- Mr Jackson and Mr Henderson undertook previous work on this matter, so would like input regarding where additional bins are required. It was agreed that the Board would

ask for a report back on the findings of this audit in order to provide members an opportunity to contribute to any provisional recommendations and provide input.

ACTION: Staff to investigate if the Cushman & Wakefield litter bin audit will look at

the requirement for additional bins due to volume (and not just replacement

or maintenance of existing bins).

ACTION: Council to provide the Board with an update on findings/provisional report

and recommendations prior to any work commencing, to ensure Board

members can contribute and provide input.

8. St Stephen's Road Carpark

- The Chair enquired if Council knew when the final design would be provided to the Board for review and feedback.
- The General Manager Customer Support would follow up on a definitive date for the design and if it would be available for the next OTCB meeting.

ACTION: Staff to enquire around timing of when the final design will be provided to the Board.

9. Speed on the Tuakau Bridge-Port Waikato Road

- The Board is awaiting the outcome of the Speed Limit Bylaw hearings and deliberations.
- Cr Eyre suggested that deliberations should discuss the need for a further, district-wide assessment of speeds around Maraes.
- Cr Eyre also noted that there were no submissions received from the Board regarding the speed limit on Bridge/Port Road.
- Mr Jackson noted that we have not heard all local voices regarding speed limit requirements in the area.
- Members believed that accidents in the area were likely higher than what was being reported.
- Mr Reeve would contact management at the 'Curly Salvage' tow trucking company to investigate statistics on post-accident pick-ups in the area.

ACTION: Mr Reeve to contact local tow trucking company for post-accident pick-ups in the area.

ACTION:Service Delivery to investigate if accident data is readily available on/around Bridge/Port Road.

6

10. West Street Carpark

 The General Manager Customer Support will follow up on photos provided by Mr Jackson and will deliver an update at the next meeting.

ACTION: Staff to follow up on photos provided by Mr Jackson and provide an updateat the next OTCB meeting.

II. Port Waikato Blueprint

- Cr Eyre provided an update over 50 responses had now been received (up from 27 reported at the previous meeting). This is considered a good response in terms of community engagement.
- Cr Eyre met with project the consultant/urban designer some weeks ago and identified areas of significance at the Port, including erosion matters and public spaces.
- Cr Eyre reported there was significant public enthusiasm around this project.

12. Public Toilets at the Alexandra Redoubt Reserve

- It was suggested that a sustainable, compostable toilet be added to this location. Mrs Watson asked the General Manager Customer Support for appropriate contacts to provide advice/guidance regarding what can and cannot be achieved in this space.
- Mr Reeve suggested it could be considered a tourist attraction, so funding may be available from a Government source.
- General Manager Customer Service would ask the Community Led Development team to advise/assist/point the Board in the right direction regarding this project.
- Cr Eyre suggested that outside funding might require a feasibility study.

| ACTION: | General Manager Customer Service to investigate the most appropriate |
|---------|--|
| | person/group for the Board to liaise with and seek advice from regarding a |
| | compostable toilet project at this location. |

ACTION: General Manager Customer Service to ask the Community Led Development team to assist and advise the Board around this project.

Planned Works for the Onewhero-Tuakau Community Board's area

Community Projects Team - Project Update

Dr Lightbody Reserve Update

• Mr Jackson noted that Kim Wood had been great with the whole project, acknowledging she had kept all well informed with high quality designs and information.

<u>Tuakau Skatepark</u>

• No update.

Tuakau Aquatic Centre

• No update.

Courts Resurfacing

• No update.

Tuakau Carparks and Civil Works Contract

No update.

St Stephen's Carpark

No update.

Tuakau Memorial Hall Flooring Recoating

No update.

Buckland Rd Development Park – Concept Planning and Engagement

 Mr Reeve noted there were now two developments in proximity at the main intersection on Elizabeth St, George St, and Escott Way (near the Buckland Rd Development Park).

ACTION: General Manager Customer Support would add Mr Reeve's concern to the Works, Services, and Issues report.

Harrisville Bridge

No update.

Sunset Beach Toilets

- Cr Eyre was concerned that key stakeholders hadn't been consulted on this project yet and felt that direction/guidance from the community is required.
- The Board decided to hold the decision until the next meeting, or alternatively, an out
 of cycle decision by email once the community has been consulted.
- The Board would likely support the decision of the community.

ACTION: This item is on hold until the next meeting.

Maretai Bay Playground Upgrade

- It was suggested that there was a significant site in this area, and Cr Eyre mentioned that the project may have been put off a few years ago because of this.
- The General Manager Customer Service will raise these matters with the relevant will project team.

ACTION: Staff would investigate the history of the playground/site and why the work was previously put on hold.

<u>Discretionary Fund Report to 1 March 2022</u> Agenda Item 6.3

The report was received [OTCB2202/02 refers] and discussion was held on the following matters:

- No requests for funding this time.
- Mr Reeve would make an online donation of \$100 to the Breast Cancer Foundation in memory of Ms Hillary Barry.
- Commitment to Belgravia for the subsidised pool entry General Manager Customer Support would follow up on signed contracts and invoices from Belgravia.

ACTION: Mr Reeve to make an online donation of \$100 to the Breast Cancer Foundation in memory of Ms Hillary Barry.

ACTION: General Manager Customer Support to follow up on signed contracts and invoices from Belgravia.

SHI Papakura to Drury project update Agenda Item 6.4

- Waka Kotahi delivered a presentation on the SHI Papakura to Drury project.
- The presentation covered a project overview, construction progress, NIMT bridges, Drury interchange improvements, Bombay interchange update and project contact details for board members and the public.

Waikato District Council Executive Update Agenda Item 6.5

The General Manager Customer Support noted the following matters:

- Several teams had been impacted by COVID-19, which has significantly affected service levels. It is hoped that service levels can return normal once we have passed the Omicron peak.
- Council had received several complaints as a result of COVID-19 related delays.
- Reforms and changes in legislation continued to proceed this year, including the Speed Limit Bylaw hearings and Dog Control Policy and Bylaw hearings. These are resource intensive and require significant levels of time/support from a staffing perspective.

<u>Chairperson's Report</u> Agenda Item 6.6

The Chairperson noted the following matters:

- The Chair met with Mrs Watson regarding the local ANZAC Day parade and a plan has been established.
- Meeting with Mr Jackson and the Tuakau Pool team went well.
- Sent an email containing information around the Waikato trails and asked that members circulate that far and wide.

Councillors' Reports

Agenda Item 6.7

Verbal reports were received on the following items:

• Cr Eyre acknowledged that Council staff are working well under very trying times and particularly thank the ELT team.

- Cr Eyre noted there had been numerous hearings and deliberations, including the Dog Control Bylaw Policy and Bylaw hearings which featured numerous submitters. Cr Eyre noted that Cr Sedgwick did an admiral job running the hearings.
- Cr Eyre acknowledged the implementation of the Easter Trading Policy at the end of February.
- Cr Eyre acknowledged that she is looking forward to connecting with the communities via face-to-face meetings when it is safe to do so.
- Cr Henderson noted that she is also looking forward to resumption of face-to-face meetings with the community.

Board Members' Reports

Agenda Item 6.8

Verbal reports were received on the following items:

- Mr Reeve spoke about the high number of near misses on the speed bump in George St. He noted that several motorists display threatening behaviour towards pedestrians at this site.
- Mr Reeve would like Council to consider what Pukekohe has done around its road signage (at several intersections) to show what was and what was not a pedestrian crossing. Mr Reeve would like to see this investigated further.
- Cr Henderson has raised the matter with staff previously. She enquired how much easier would it be to convert those two pedestrian crossings.
- Mrs Watson spoke about ANZAC Day, stating that she had spoken with the Chair regarding their plans and had booked the town hall in the event of poor weather conditions. However, at this point they aim to use the same outdoor site that was used in 2021.
- Mrs Watson enquired around who she needed to speak/work with at Council around the ANZAC Day plans (e.g. booklets, etc).
- Mrs Watson asked the Board to commit to spending \$400 on food (for people who enter the hall) as part of the local ANZAC Day event.
- Mr Jackson enquired around long-term plans around the Les Batkin Reserve to find out the long-term position around the Les Batkin reserve.

ACTION: Staff to add Mr Reeve's query regarding dangerous/threatening activity at the speed bump on George Street to the Works Actions list.

ACTION: Mr Reeve would log a service request with full details around the speed

bump/pedestrian crossing signage matter he raised (particularly regarding

George Street in Tuakau).

ACTION: Staff to investigate the long-term plans around the Les Batkin Reserve.

Resolved: (Mrs Watson/Mrs Conroy)

THAT the Onewhero-Tuakau Community Board approves the allocation from their Discretionary Fund for the amount of \$400 towards ANZAC Day catering/food.

CARRIED OTCB2203/04

There being no further business the meeting was declared closed at 8.17pm.

Minutes approved and confirmed this

day of

2022.

C Conroy CHAIRPERSON



Open

To Report title Onewhero-Tuakau Community Board Subdivision 0072/21 Create Developments Ltd, 666 Onewhero-Tuakau Bridge Rd, Onewhero -Proposed Road Name List

1. Purpose of the report Te Take moo te puurongo

To seek approval from the Onewhero-Tuakau Community Board on the Road Naming application for Subdivision 0072/21, 666 Onewhero-Tuakau Bridge Road, Onewhero.

2. Executive summary Whakaraapopototanga matua

This report requests that the Onewhero-Tuakau Community Board approve the attached proposed road name list prepared by the developer Avant Developments Ltd and supported by Council Roading Team.

The list has been checked by staff against the Road Naming Policy.

This report recommends that the Onewhero-Tuakau Community Board approve the attached list of names for road naming purposes in the Onewhero-Tuakau Bridge Road subdivision in Onewhero. Staff confirm that the recommendation complies with the Council's legal requirements and Road Naming Policy.

3. Staff recommendations Tuutohu-aa-kaimahi

THAT the Onewhero-Tuakau Community Board:

a. approves the following three proposed road names submitted by the developer, Create Developments Ltd, for SUB 0072/21 666 Onewhero-Tuakau Bridge Road, Onewhero.

Road 1

- Kaipo Heights Drive
- Onehua Lane
- Teitei Drive

4. Background Koorero whaimaarama

SUB 0072/21 is a Village Zone development by Create Developments on approximately 8 hectares at 666 Onewhero-Tuakau Bridge Road, Onewhero. The development is consented to create 25 new lots in the Onewhero Village.

A list of suggested Road Names suitable for posting within the development have been prepared by Create Developments Ltd.

Staff have reviewed the list and excluded any names where duplication, sound similarity or duplicated street type (e.g. street, road, avenue, boulevard, junction, crescent, etc) may cause any travel uncertainties in the Waikato District.

The recommended list has been checked against Google mapping and NZ Post. When potential names are selected from the list for allocation, a further check will be made for new duplications.

This report is submitted in accordance with section 1.2 of the Road Naming Policy as follows:

1.2 Request for Road Name not from the "Approved List" of Road Names (a) Where an "Approved List" is not available or the subdivision developer wishes to choose their own road names, the developer shall make a request to Council's Roading Asset Team.

Discussion and analysisTaataritanga me ngaa tohutohu

The table below provides a list of recommended historical, social, cultural and geographic themed names, background to the name choice, an indication of any potential duplication or sound similarity issues, and the exclusion of any suffix if applicable as per Road Naming Policy.

| Name | Reason | Location of duplicate or similar | OFFICE USE ONLY | |
|--------------------------|---|-------------------------------------|--|----------------------|
| (in order of preference) | neuson | sounding name in NZ | Classification Exclusion and notes | Approved or Declined |
| ROAD I | | | | |
| Kaipo Heights Drive | A fitting name as the development is situated on the southern elevation of the Onewhero volcanic tuff ring. Adjacent to the historically named Kaipo Flats Road which is situated in the crater of the tuff ring. | · | Road | Approved Roading |
| Onehua Lane | Meaning Productive soils. This land is situated on the edge of volcanic lands and contains productive soils. | | Approved Roading | Approved Roading |
| Teitei Drive | Meaning height, altitude. The development is elevated with great northerly views over the volcanic basin. | I. Teitei Rise, Flat Bush, Auckland | Rise | Approved Roading |

5.1 Financial considerations

Whaiwhakaaro puutea

There are no material financial considerations associated with the recommendations of this report. All costs for new road names are being met by developers.

5.2 Legal considerations

Whaiwhakaaro-aa-ture

Staff confirm that the staff recommendation complies with the Council's legal and policy requirements.

5.3 Strategy and policy considerations

Whaiwhakaaro whakamaaherehere kaupapa here

The report and recommendations are consistent with the Council's policies, plans and prior decisions.

5.4 Maaori and cultural considerations

Whaiwhakaaro Maaori me oona tikanga

The three proposed road names include te reo. Local lwi have been included in the consultation group as part of the road naming process.

6. Significance and engagement assessment Aromatawai paahekoheko

6.1 Significance

Te Hiranga

The decisions and matters of this report are assessed as of low significance, in accordance with the Council's <u>Significance and Engagement Policy</u>.

6.2 Engagement

Te Whakatuutakitaki

Onewhero-Tuakau Community Board consultation around private road naming has been undertaken in accordance with Council policy and standard operating procedures.

| Highest Inform level of engagement | | n Consu | lt Involve | Collaborate | Empower |
|--|--------------------|----------|-------------------------------------|--------------|------------|
| Tick the appropriate box/boxes and specify what it involves by providing a brief explanation of th tools which will bused to engage (refer to the projeengagement planapplicable). | ne nect n if | | | | |
| Planned | In Progress | Complete | ve been or will be er | igaged with: | |
| | | | Internal | | |
| | ✓ | | Community Boards/Community Committe | | Committees |
| | | ✓ | Waikato-Tainui/Local iwi and hapuu | | uu |
| | | | Affected Communities | | |
| | | | Affected Businesses | | |
| | | | Other (Please Specify) | | |
| 7. Next steps Ahu whakamua | | | | | |

The approved report and associated road name list will be presented to the subsequent Infrastructure Committee meeting.

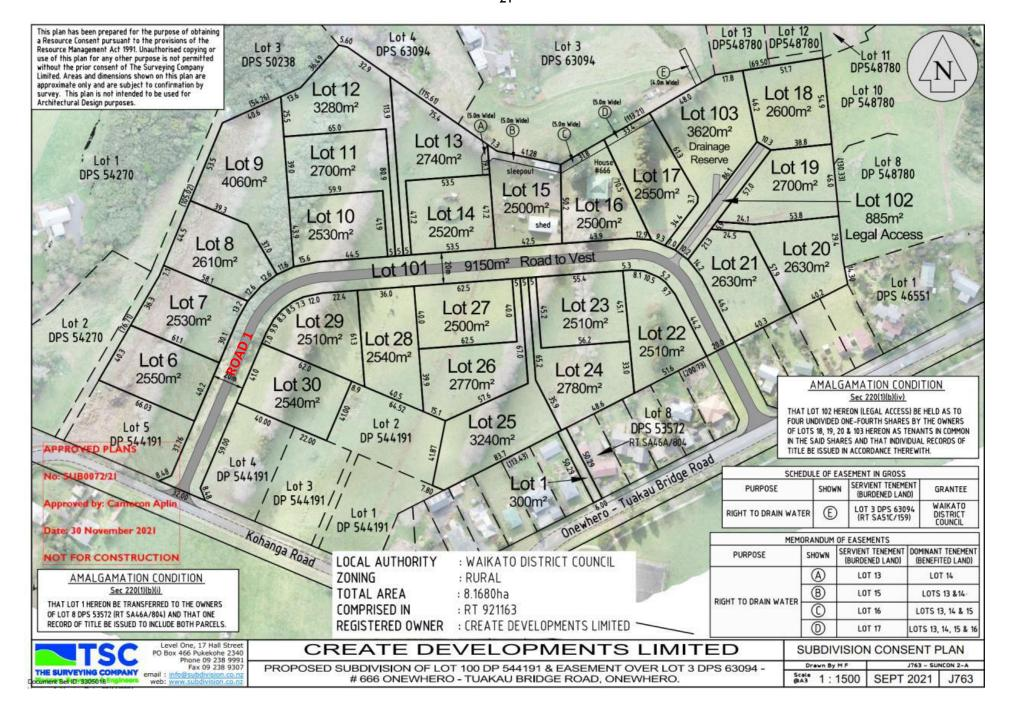
8. Confirmation of statutory compliance Te Whakatuuturutanga aa-ture

| To Titlatta da | | | | |
|--|-----------|--|--|--|
| As required by the Local Government Act 2002, staff confirm the following: | | | | |
| The report fits with Council's role and Onewhero-Tuakau Community Boards Terms of Reference and Delegations. | Confirmed | | | |
| The report contains sufficient information about all reasonably practicable options identified and assessed in terms of their advantages and disadvantages (<i>Section 5.1</i>). | Confirmed | | | |
| Staff assessment of the level of significance of the issues in the report after consideration of the Council's Significance and Engagement Policy (Section 6.1). | Low | | | |
| The report contains adequate consideration of the views and preferences of affected and interested persons taking account of any proposed or previous community engagement and assessed level of significance (Section 6.2). | Confirmed | | | |
| The report considers impact on Maaori (Section 5.5) | Confirmed | | | |
| The report and recommendations are consistent with Council's plans and policies (<i>Section 5.4</i>). | Confirmed | | | |
| The report and recommendations comply with Council's legal duties and responsibilities (<i>Section 5.3</i>). | Confirmed | | | |

9. Attachments Ngaa taapirihanga

Attachment 1 – Development Road Map

| Date: | 26 April 2022 |
|----------------|--|
| Report Author: | Hamish Cairns, Acting Roading Corridor Engineer |
| Authorised by: | Roger MacCulloch, General Manager Service Delivery |





Open

To Report title Onewhero-Tuakau Community Board Subdivision 0003/19 19 Dominion Road, Tuakau -Proposed Road Name List

Purpose of the report Te Take moo te puurongo

To seek approval from the Onewhero-Tuakau Community Board on the Road Naming application for Subdivision 0003/19, 19 Dominion Road, Tuakau.

2. Executive summary Whakaraapopototanga matua

This report requests that the Onewhero-Tuakau Community Board approve the attached proposed road name list prepared by the developer and supported by Council Roading Team.

The list has been checked by staff against the Road Naming Policy.

This report recommends that the Onewhero-Tuakau Community Board approve the attached name for road naming purposes in the Dominion Road subdivision in Tuakau. Staff confirm that the recommendation complies with the Council's legal requirements and Road Naming Policy.

3. Staff recommendations Tuutohu-aa-kaimahi

THAT the Onewhero-Tuakau Community Board:

a. approves the following proposed road name submitted by the developer for SUB 0003/19 19 Dominion Road, Tuakau.

Road 1

Will Cooper Way

4. Background Koorero whaimaarama

SUB 0003/19 is a single Right of Way residential development on, more or less, two acres at 19 Dominion Road, Tuakau. The development is consented to create 5 new lots situated on the northern side of Dominion Road.

The Developer has proposed one suitable Road Name for posting in the Tuakau area. The second choice Road Name "Cooper" is from the existing Onewhero-Tuakau pre-approved road name list.

Staff have reviewed the list and excluded any names where duplication, sound similarity or duplicated street type (e.g. street, road, avenue, boulevard, junction, crescent, etc) may cause any travel uncertainties in the Waikato District.

The recommended list has been checked against Google mapping and NZ Post. When potential names are selected from the list for allocation, a further check will be made for new duplications.

This report is submitted in accordance with section 1.2 of the Road Naming Policy as follows:

1.2 Request for Road Name not from the "Approved List" of Road Names
(a) Where an "Approved List" is not available or the subdivision developer wishes to choose their own road names, the developer shall make a request to Council's Roading Asset Team.

Discussion and analysisTaataritanga me ngaa tohutohu

The table below provides a list of recommended historical, social, cultural and geographic themed names, background to the name choice, an indication of any potential duplication or sound similarity issues, and the exclusion of any suffix if applicable as per Road Naming Policy.

| Name | Reason | Location of duplicate or similar | OFFICE USE ONLY | |
|--------------------------|--|--|--|----------------------|
| (in order of preference) | neason | sounding name in NZ | Classification Exclusion and notes | Approved or Declined |
| ROAD I | | | | |
| Will Cooper Way | Descendant of the well-known Cooper family in the area. | None. | Approved Roading | Approved Roading |
| Coopers Way | Available road name from the OTCB pre-approved road name list. | Cooper Crescent, Cambridge Cooper Street, Pukekohe Cooper Crescent, Otara Cooper Street, Grey Lyn Cooper Place, Hamilton | Crescent Street Place | Approved Roading |

5.1 Financial considerations

Whaiwhakaaro puutea

There are no material financial considerations associated with the recommendations of this report. All costs for new road names are being met by developers.

5.2 Legal considerations

Whaiwhakaaro-aa-ture

Staff confirm that the staff recommendation complies with the Council's legal and policy requirements.

5.3 Strategy and policy considerations

Whaiwhakaaro whakamaaherehere kaupapa here

The report and recommendations are consistent with the Council's policies, plans and prior decisions.

5.4 Maaori and cultural considerations

Whaiwhakaaro Maaori me oona tikanga

As there is only one Right of Way requiring naming and the list of preferred road names are historical themed and/or pre-approved. Mana Whenua consultation was not required.

6. Significance and engagement assessment Aromatawai paahekoheko

6.1 Significance

Te Hiranga

The decisions and matters of this report are assessed as of low significance, in accordance with the Council's <u>Significance and Engagement Policy</u>.

6.2 Engagement

Te Whakatuutakitaki

Onewhero-Tuakau Community Board consultation around private road naming has been undertaken in accordance with Council policy and standard operating procedures.

| Highest level of engagemen | Inform | Consu | lt | Involve | Collaborate | Empower |
|--|--------------------|------------------------|---------------------------------------|------------------|-------------|---------|
| Tick the appropriate box/boxes and specify what it involves by providing a brief explanation of the tools which will be used to engage (refer to the project engagement plan if applicable). | | | | | | |
| Planned | In Progress | Complete | ve be | en or will be en | gaged with: | |
| | Internal | | | | | |
| | ✓ | | Community Boards/Community Committees | | Committees | |
| | | | Waikato-Tainui/Local iwi and hapuu | | uu | |
| | | | Affected Communities | | | |
| | | | Affected Businesses | | | |
| | | Other (Please Specify) | | | | |
| | : steps whakamu | ıa | | | | |

The approved report and associated road name list will be presented to the subsequent Infrastructure Committee meeting.

8. Confirmation of statutory compliance Te Whakatuuturutanga aa-ture

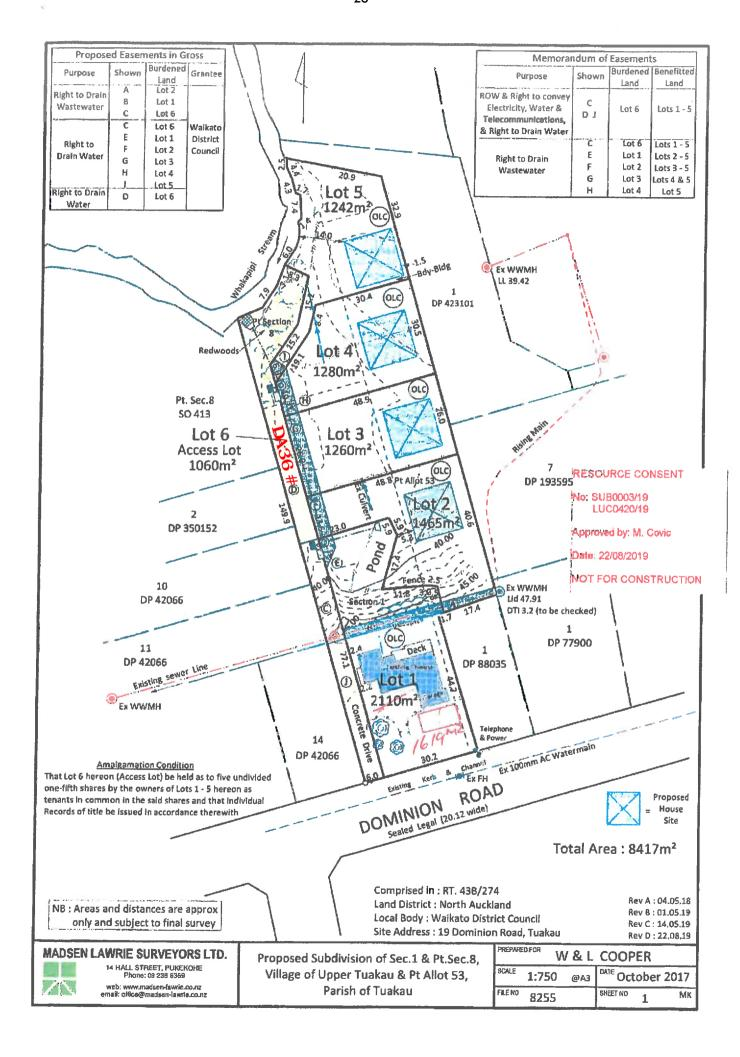
| ic Whakataatai ataiiga aa-tai c | | | | |
|--|-----------|--|--|--|
| As required by the Local Government Act 2002, staff confirm the following: | | | | |
| The report fits with Council's role and Onewhero-Tuakau Community Boards Terms of Reference and Delegations. | Confirmed | | | |
| The report contains sufficient information about all reasonably practicable options identified and assessed in terms of their advantages and disadvantages (<i>Section 5.1</i>). | Confirmed | | | |
| Staff assessment of the level of significance of the issues in the report after consideration of the Council's Significance and Engagement Policy (Section 6.1). | Low | | | |
| The report contains adequate consideration of the views and preferences of affected and interested persons taking account of any proposed or previous community engagement and assessed level of significance (Section 6.2). | Confirmed | | | |
| The report considers impact on Maaori (Section 5.5) | Confirmed | | | |
| The report and recommendations are consistent with Council's plans and policies (<i>Section 5.4</i>). | Confirmed | | | |
| The report and recommendations comply with Council's legal duties and responsibilities (<i>Section 5.3</i>). | Confirmed | | | |

9. Attachments Ngaa taapirihanga

Attachment 1 – Development Road Map

Attachment 2 – Onewhero-Tuakau pre-approved road name list

| Date: | 26 April 2022 |
|----------------|--|
| Report Author: | Hamish Cairns, Acting Roading Corridor Engineer |
| Authorised by: | Roger MacCulloch, General Manager Service Delivery |



Revised Tuakau Community Board Road Names List 6 May 2019

Names form the WWI Tuakau Honours Board (Tuakau War Memorial Hall):

Bergrie Burns Cook Dorricott Feather

Grant Hamilton Linder List Lyle-Young

McGahan McNeil Percy (Used) Prescott Vicars

Maori Peoples Name from Tuakau:

Abraham Cooper Hira (Used) Hoete Kukutal

<mark>Rapana</mark>

Local Names:

Aarts Bhana <mark>Booker</mark> Daya

Trees:

Ngaio Raupō

Food:

Kōmata Kānga īnanga Pāua <mark>Pipi</mark>

= Not Available



Open - Information only

To Onewhero-Tuakau Community Board

Report title | Works, Actions & Issues Report:

Status of Items April 2022

1. Purpose of the report

Te Take moo te puurongo

The purpose of this report is to update the Onewhero-Tuakau Community Board on actions and issues arising from the previous meeting and works underway in April.

2. Staff recommendations

Tuutohu-aa-kaimahi

THAT the Onewhero-Tuakau Works, Actions & Issues Report: Status of Items for April 2022 be received.

3. Attachments Ngaa taapirihanga

Attachment 1 – OTCB Projects-Issues-Activities and Actions April 2022

Attachment 2 - Tuakau Bridge Port Waikato Road 10 year crash history 2012-2021

| Date: | 13 April 2022 |
|----------------|--|
| Report Author: | Evonne Miller |
| Authorised by: | Sue O'Gorman, General Manager Customer Support |

Onewhero-Tuakau Community Board Actions - April 2022

| | Actions | To Action | Update/Response |
|----|--|-------------------------------------|--|
| 1. | Clarification was required as to whether the Board or Council would need to allocate funding for the quote received for the Port Waikato and Tuakau lighting reports. Questions raised what actions would result with proceeding with the report. The District Wide Lighting Review had been budgeted for in the Long-Term Plan. The Board expressed support for expediating the lighting reviews for Port Waikato and Tuakau. ACTION: 15/03/2022 - This item to remain on the schedule pending completion. | Service Delivery Roading/Ross Bayer | April 2022: The consultant has advised that the report will be available by the end of April March 2022: Verbal update to be provided at the meeting. — Report is not yet available January 2022: As per November comments this work has been commissioned and report will be available in February. |
| 2. | George St/Buckland Road corner Council was still waiting for funding determinations from Waka Kotahi. ACTION: 15/03/2022 - This item to remain on the schedule pending completion of job. | Service Delivery - Ross Bayer | April 2022: Staff are working on this as NZTA have approved funding. Will not be completed this financial year. Likely date for changes October/November. March 2022: Pricing on site testing, survey, and flow assessments are being reviewed. January 2022: This project is subject to funding and the available funds will be determined in February budget review meeting. |

| | Actions | To Action | Update/Response |
|----|---|--|--|
| 3. | Speed Bend on Jellicoe Avenue, Tuakau, to be installed. ACTION: 15/03/2022 - This item to remain on the | Vern Reeve Candi Ngataki | |
| 4. | schedule pending lodgement of a service request. Tuakau Pool Upgrade Project ACTION: 15/03/2022 - This item to remain on the schedule | Service Delivery Facilities Caroline Conroy Shaun Jackson | April 2022: WDC Facilities & Projects team are meeting with Caroline Conroy, Shaun Jackson, Councillor Church & Councillor Henderson on Thursday 14 April 2022, to discuss the Entrance Tuakau Pools project. H20 has completed a full investigation into an ongoing leak. It took 2 months to assess where the leak was coming from. We have been given a quote for works to be completed including cutting out the pool, fixing the manifold and replacing all old pipe work. This has been approved and will be project managed by Cushman & Wakefield. March 2022: WDC Facilities team has meet with Shaun Jackson and Caroline Conroy on 21/02/22 to discuss the upgrade of the aquatic centre's public access/entranceway. This project is being developed by WDC Project's team who are scoping up a project brief to engage an architect to undertake initial joint site investigations with WDC, community board representatives, and Belgravia. Feasible options and recommendations will be produced where possible along with high level costings for consideration. On selection of preferred option detailed design and consent will commence. |
| 5. | Tuakau Youth Centre Building Project A funding application for \$50,000.00 would be required to move this project forward. ACTION: 15/03/2022 – Request to update the board at next meeting Tuesday 26 April 2022. | Community Growth – Economic Development Advisor, Jason Marconi | April 2022: Jason Marconi met with the Tuakau Youth Group Committee (March 21st) to gain an understanding of the project/funding requirements of the group. • The existing plan is to add a covered, wooden deck to the front of their building at Lightbody reserve. |

| | Actions | To ³³ Action | Update/Response |
|----|--|-------------------------|---|
| | | | This plan would allow for the youth group to continue providing their program during inclement weather- currently they either cancel or relocate This plan would only address current demand and does not future proof for any community growth. It is also very difficult to engage the older youth (and potential leaders) as they need their own space separate from the youngsters and to allow for age specific activities Jason is currently investigating whether it is possible to increase the building footprint in the domain concept/masterplan to accommodate a larger (new?) building. Once established I will meet with the Youth Group committee again to discuss which option they would like to proceed with. March 2022: Verbal update to be provided at the meeting. |
| 6. | Rubbish in the Tuakau CBD Existing rubbish bins in Tuakau required refurbishment. ACTION: 15/03/2022 – Staff to investigate if the Cushman & Wakefield litter bin audit will look at the requirement for additional bins due to volume (and not just replacement or maintenance of existing bins). Council to provide the Board with an update on findings/provisional report and recommendations prior to any work commencing, to ensure the Board members can contribute and provide input. | Service Delivery | April 2022: This will not be looking at requirements for additional bins. It's only looking at current bins and those needing replacement/maintenance so a prioritisation process can be undertaken. Any additional bins can be a subsequent project, but noting that would also need to be subject to budgetary constraints which are not just in my area i.e. funded variably by Roading (if roadside) or Community Connections (in reserves etc) or NZTA (if on highways). March 2022: Cushman & Wakefield will be conducting a litter bin audit of the district, covering where the bins are situated; the contractors emptying them and a condition assessment of the bins to prioritise a programme for replacement. |

| | Actions | To Action | Update/Response |
|----|---|--|---|
| 7. | St Stephens Road Car Park Staff to provide the Board with information on the St Stephens Ave carparking spaces. ACTION: 15/03/2022 – Staff to enquire around timing of when the final design will be provided to the Board. | Service Delivery Community - Niall McGrath | April 2022: The team have liaised with Shaun Jackson and the recommendations/ideas provided will be considered in the design. Scope has been confirmed including entranceway condition/width, carpark layout/markings, how surrounding properties will access their land, signage & toilet/footpath interface. The carpark is to be upgraded with new, asphalt surfacing, kerb, line marking, and entrances. BTW surveyors have completed the site survey and are undertaking final checks before sending it through to Tonkin and Taylor consultants for detailed design. Timeframes will be made available once the schedule for design is confirmed. It is not expected to be available for review at the April meeting. March 2022: Access issues are still being considered. The intention is not to unduly inhibit access to the back of the neighbouring buildings. The final design will be provided to the Board for review and feedback. |
| 8. | Speed on Tuakau Bridge-Port Waikato Road Waiting in consultation phase of the Speed Limit Bylaw – hearings and deliberations. ACTION: 15/3/2022 Service Delivery: to investigate if accident data is readily available on/around Bridge/Port Road. ACTION: 15/3/2022 Mr Reeve to contact local tow trucking company for post-accident pick-ups in the area. | Service Delivery - Roading | April 2022: Accident data has been proved to the Board, see attachment to this report. No changes are planned other than at Te Kohanga School where speed will change to 60/40. March 2022: Awaiting the outcomes of hearings and deliberations. |
| 9. | West Street Carpark Line marking in the carpark was required. ACTION: 15/03/2022 – Sue O'Gorman to follow up on photos that Shaun Jackson provided. | Service Delivery/Shaun Jackson | April 2022: Verbal update to be provided at the meeting. March 2022: Verbal update to be provided at the meeting. |

| | Actions | To ³⁵ Action | Update/Response |
|-----|---|--|---|
| | | | January 2022: Mr. Jackson to give a verbal update at the meeting. |
| | | | November: The West Street carpark is recorded in our asset register as being in average condition. Because of this, it is not programmed for renewal in the next three years. Can the Community Board please expand on the issues they have listed and explain exactly what the issues are in relation to appearance, lighting and line marking. If the issues indicate the current asset condition is incorrect we will be able to add this carpark into the carpark renewals programme and provide them with a timeframe for when this work will be undertaken. |
| 10. | Port Waikato Blueprint ACTION: 15/03/2022 - Over 50 responses received from Port Waikato. This is considered a good response in terms of community engagement. | Community Growth Jim Ebenhoh | April 2022 A cross-Council group discussed all the survey responses and is now working on pulling together a public information pack to distribute prior to the public workshop on 3 May. |
| | | | January 2022: Waikato District Council released a questionnaire in November to help begin the process for the Port Waikato Local Area Blueprints. Port Waikato residents can participate in the questionnaire, and let us know what is important to them, and how we can address or facilitate those needs and aspirations. The questionnaire has been promoted on various platforms and can be completed online or in a hard copy. The questionnaire will close on Friday 28 January. |
| 11. | Public Toilets at the Alexandra Redoubt Reserve/ Request for sustainable great toilets | Community Led Development Advisor Jason Marconi | April 2022: Jason Marconi met with Verne Reeve to discuss toilet at Alexander Redoubt (April 6th) |
| | ACTION: 15/03/2022 - The General Manager Customer Support to investigate the most appropriate person/group for the Board to liaise with and seek advice from regarding a compostable toilet project for this location. | | Key discussion points: Potentially this could be promoted as a unique historic site to drive up visitor numbers |

| | Actions | To Action | Update/Response |
|-----|--|---|---|
| | | | Currently there is no data to support usage trends of the redoubt- something that would need to be addressed in order to build a case for investment from funders and/or council Verne suggested the Board start a registrar of potential composting toilet sites for locations that may become popular to reference when funding / LTP opportunities arrive (e.g. TIF fund)-Alexander Redoubt, Kowhai Downs, others? Community built/maintained toilets on council land needs consideration: Who will service, sustainability, funds for maintaining, how is the level of service regulated to achieve council standards, health risks with mismanaged or neglected toilets There is a toilet block on the Tuakau Domain (Alexandra Redoubt Rd) that needs to be upgraded/refitted. Jason will investigate if/when this could happen in relation to new toilet strategy and associated funding. This would service visitors / events at the Domain, Cemetery and Redoubt. Clear signage to inform visitors where the toilet is located would be important- especially at the redoubt March 2022 Verbal update to be provided at the meeting. 15/03/2022 |
| 12. | Buckland Rd Development Park – Concept Planning & Engagement Mr Reeve noted there were now two developments in proximity at the main intersection on Elizabeth Street, George Street and Escott Way (near the Buckland Rd Development Park). ACTION: 15/03/2022 – Please provide an update to the Board for the meeting scheduled Tuesday 26th April 2022. | Consents - LDE Team Leader David Bastion | April 2022: I have looked at the Hughes Development at the end of Escotts Rd and confirm that traffic effects were considered at the time the consent was processed. The applicant provided a traffic assessment and this was then peer reviewed by an expert engaged by Council. The assessment did not consider the effects of the development to be no more than minor at George St. |

| | Actions | To Action | Update/Response |
|-----|--|---|---|
| | | | The more recent development at 39 Elizabeth St by GDP Developments also provided a traffic assessment which assessed the effects on the local road networks and acknowledged George St intersection would be the main connection to the site. The assessment found the existing road network to have sufficient capacity and did not highlight any issues. |
| | | | I recommend that if the intersection is experiencing delays or an elevated level of potential for crashes then this should be investigated by the Roading team for reassessment. |
| 13. | Les Batkin Reserve ACTION: 15/03/2022 - The Board is interested long term plans around the Les Batkin Reserve — what is happening in the long-term planning, are there any reviews etc. The reserve is now being used very significantly. | Service Delivery – Megan May/Rebecca Law | April 2022: Les Batkin Reserve will be incorporated into the Neighbourhood Park Reserve Management Plan review scheduled for 2024. The General Policies Reserve Management Plan is Scheduled this year (2022) for review and will have rules (policies and objectives) that will apply to all Waikato District Council reserves. A proposed item to be included in the General Policies RMP is the development of Reserve Concept Plans. The Les Batkin Reserve has been noted to be included in this process once established. |
| 14. | ACTION: 15/03/2022 - The Board would like to know what the status is with the Liverpool St "Carpark Area" opposite the hotel – believe there is some sort of public/private interface going on and maybe someone using the space illegally? | Service Delivery – Megan May Antony Averill | April 2022: The property is held by the Council as general land and is not a reserve. It is zoned Business. The neighbour occupied the site temporarily without permission. We will need to undertake a review of this site to determine what it is to be used for with the Community. |
| 15. | Review of Pedestrian Crossing in Tuakau main street ACTION: 15/03/2022 – Vern Reeve to lodge a service request with full details around the speed bump/pedestrian crossing signage matter he raised (particularly regarding George Street in Tuakau). | OTCB - Vern Reeve | |

| | Actions | To ³⁸ Action | Update/Response |
|-----|---|-------------------------|---|
| 16. | Onewhero Village surveillance cameras ACTION: 15/03/2022 - Council to investigate installation of additional surveillance cameras in Onewhero Village. | Service Delivery | April 2022: Verbal update to be given at the meeting. |
| 17. | Review of Community Board Charter ACTION: Parked pending Representation Review. 15/03/2022 Remain on the schedule | Democracy | |

Planned Works for the Onewhero-Tuakau Community Board's area

Community Projects Team - Project Update

Sunset Beach Toilet

The project manager has discussed with Cr Eyre feedback on the location options. Cr Eyre will follow up with the PWRRA and RWRG on their feedback regarding any particular issues with any of the options, particularly the preferred Option A.

The timeframe for delivery is still being developed. With the omicron wave ongoing, the availability of contractors over the coming months is still uncertain. Once confirmed, the scheduled dates for relocation and the associated works will be made available.

Maraetai Bay Playground Upgrade.

Following a query that there may have been a significant site there, the project manager met on site with an iwi representative/kaumatua who advised that there is no cultural significance within this site that needs to be considered while undertaking the playground upgrades.

Consultation will continue around July and timeframes for design and construction can then be determined.

Tuakau Skatepark

Earthworks, drainage and power installation are now complete. The contractor is now forming skate features and preparing for concreting.



Tuakau Skatepark construction underway

Tuakau Aquatic Centre

The initial scoping meeting has been held with the Facilities team, discussing issues and objectives. Discussion has been held with Belgravia regarding access.

The project manager will coordinate a site meeting with Cr Church, Cr Henderson, Community Board Representatives, and the Facilities team for full site walkover and discussions to develop scope. Will then be able to develop the brief to the architects and develop the project programme.



Tuakau Aquatic Centre

Lightbody reserve Carpark

Design complete. Contract to go to the market for tendering over winter.

St Stephen's Carpark

The team have liaised with Shaun Jackson and the recommendations/ideas provided will be considered in the design.

Scope has been confirmed including entranceway condition/width, carpark layout/markings, how surrounding properties will access their land, signage & toilet/footpath interface. A survey of the site has been undertaken to confirm the heights of existing features.

The carpark is to be upgraded with new, asphalt surfacing, kerb, linemarking, and entrances. The design is with Tonkin and Taylor consultants.

Lightbody Reserve Courts Resurfacing

In the planning phase.

Tuakau Memorial Hall Flooring Recoating

In the planning phase.

Harrisville Bridge Replacement (intersection of Dominion Rd, Tuakau)

In the planning and investigation phase. Confirming NZTA funding.

| Social Cost Crash severity | Number of Police attended | Fatal injury cc Serious inju | on com Minor inium | u su Man iniunu s | nunt Einansialus Cea | urb waar Grach data G | rach time. Day of th | a Manth of a lawanter | and Malidau - Altornatio | re Census are Police distr Locality/su Regional cr Intersecti | a Side read - Eesture - Di | etoneo fe Obioet eteu Obioet et | . Maxament Band Safet Ba | etad can Adul | icani ce Band mark Band tun | o. Bood supur | Drimanuru | Etroot liab | ht Natural Lig Primary we Vehicle 1 type |
|--|---------------------------|------------------------------|--------------------|-------------------|----------------------------|---|---------------------------------|------------------------------|--------------------------|--|--------------------------------|--------------------------------------|--|---------------|---|--------------------|-----------|--------------|--|
| \$42,900 Non-Injury Crash | 1 Yes | 0 0 | 0 | 0 Ct Non-injury c | 1 2011/2012 | 2012 May 18 2012 1: | 13:10 Friday | May No | enc Holiday Alternation | Onewhero Counties/N Port Waika Waikato Rr No | KLONDYKE ROAD | 2000 Cliffs | Lost Cntl B Bend-Lost | 100 | Centre line 2-way | Curved | | None | Overcast Light rain Car/Wagon |
| \$109,000 Minor Crash | 1 Yes | 0 | 0 | 2 | 0 2011/2012 | 2012 Mar 10 2012 12 | 7:50 Saturday | | | Onewhero Counties/N Te Kohangi Waikato Ri No | HULL ROAD | 1400 Fences Ditches | Lost Cntl B Bend-Lost (| 100 | Centre line 2-way | | | None | Bright sun Fine SUV |
| \$109,000 Minor Crash \$109,000 Minor Crash | 1 Yes 1 Yes | 0 | 0 | 1 | 0 2011/2012 0 2012/2013 | 2012 Apr 16 2012 12 2012 Dec 28 2012 12 | 20:00 Monday 15:13 Friday | April No December No | Christmas New Year | Onewhero Counties/N Port Waika Waikato Ri No Onewhero Counties/N Onewhero Waikato Ri No | COBOURNE PLACE RIVER ROAD | 2140 Fences 2400 Fences Ditches | Lost Cntl B Bend-Lost (Lost Cntl/S Straight-Lo | 100 | Nil 2-way Centre line 2-way | | | None None | Dark Fine SUV Overcast Fine Car/Wagon |
| \$109,000 Minor Crash | 1 Yes | 0 | ō | 1 | 0 2012/2013 | 2012 Oct 22 2012 12 | 12:41 Monday | October No | Labour Weekend | Onewhero Counties/N Te Kohangi Waikato Ri No | HULL ROAD | 420 Embankments | Lost Cntl B Bend-Lost (| 100 | 45 Centre line 2-way | | | None | Overcast Light rain Car/Wagon |
| \$42,900 Non-Injury Crash | 1 Yes | 0 | 0 | 0 | 1 2012/2013 | 2012 Nov 30 2012 12 | 9:20 Friday | November No | | Onewhero Counties/N Onewhero Waikato Ri No | FROST ROAD | 1000 Embankments | Lost Cntl B Bend-Lost (| 100 | Centre line 2-way | | | None | Overcast Fine Car/Wagon |
| \$42,900 Non-Injury Crash \$42,600 Non-Injury Crash | 1 Yes 1 Yes | 0 | 0 | 0 | 1 2012/2013 | 2012 Sep 21 2012 12 2013 Feb 12 2013 12 | 22:30 Friday 13:00 Tuesday | September Yes February No | | Onewhero Counties/N Onewhero Waikato Ri No Onewhero Counties/N Port Waika Waikato Ri No | RIVER ROAD | 1360 Poles 4400 Trees | Lost Cntl/S Straight-Lo Lost Cntl B Bend-Lost (| 100 | Centre line 2-way 80 Centre line 2-way | Straight Curved | | None | Dark Fine Van Bright sun Fine SUV |
| \$110,000 Minor Crash | 2 Yes | 0 | 0 | 2 | 1 2012/2013 | 2013 Feb 12 2013 12 2013 Feb 11 2013 12 | 18:05 Monday | February No | | Onewhero Counties/N Te Kohangi Waikato Ri No | HULL ROAD | 1000 Cliffs | Head On C Bend-Lost | 100 | Centre line 2-way | | | None | Bright sun Fine Car/Wagon |
| \$110,000 Minor Crash | 1 Yes | 0 | 0 | 1 | 0 2012/2013 | 2013 Jun 1 2013 12: | 21:50 Saturday | | Queens Birthday | Onewhero Counties/N Onewhero Waikato Rr No | RIVER ROAD | 120 | Lost Cntl B Bend-Lost (| 100 | Centre line 2-way | | | None | Dark Fine Car/Wagon |
| \$110,000 Minor Crash \$42,600 Non-Injury Crash | 1 Yes 1 Yes | 0 | 0 | 1 | 0 2012/2013 1 2012/2013 | 2013 Apr 2 2013 12: 2013 Feb 27 2013 12 | 6:50 Tuesday 19:44 Wednesd | April No la February No | | Onewhero Counties/N Onewhero Waikato Ri No Onewhero Counties/N Port Waika Waikato Ri No | RIVER ROAD MAUNSELL ROAD | 130 410 Poles | Lost Cntl B Bend-Lost (Lost Cntl B Bend-Lost (| 100 100 | Centre line 2-way Centre line 2-way | | | None None | Dark Fine Car/Wagon Bright sun Fine Car/Wagon |
| \$42,600 Non-Injury Crash | 1 Yes | 0 | 0 | 0 | 1 2013/2014 | 2013 Sep 14 2013 12 | 14:00 Saturday | September Yes | | Onewhero Counties/N Onewhero Waikato Rr No | FROST ROAD | 1440 | Lost Cntl B Bend-Lost | 100 | Centre line 2-way | Curved | | None | Overcast Heavy rain Car/Wagon |
| \$110,000 Minor Crash | 2 Yes | Ö | 0 | 2 | 0 2013/2014 | 2013 Jul 22 2013 12: | 5:20 Monday | | | Onewhero Counties/N Te Kohangi Waikato Ri No | FROST ROAD | 2100 | Head On C Bend-Lost (| 100 | Centre line 2-way | | | None | Dark Mist or Fog Car/Wagon |
| \$110,000 Minor Crash \$116,000 Minor Crash | 1 Yes 1 Yes | 0 | 0 | 1 | 0 2013/2014 0 2013/2014 | 2013 Dec 4 2013 12: 2014 May 13 2014 1. | 7:15 Wednesd 8:50 Tuesday | la December No May No | | Onewhero Counties/N Onewhero Waikato Ri No Onewhero Counties/N Onewhero Waikato Ri No | FROST ROAD RIVER ROAD | 1440 Cliffs 3680 Ditches | Lost Cntl B Bend-Lost (Lost Cntl B Bend-Lost (| 100 100 | Centre line 2-way Centre line 2-way | | | Null | Overcast Heavy rain Car/Wagon Bright sun Fine Car/Wagon |
| \$40,900 Non-Injury Crash | 1 Yes | 0 | 0 | 0 | 1 2013/2014 | 2014 Jan 26 2014 12 | 18:35 Sunday | January Yes | | Onewhero Counties/N Port Waika Waikato Rr No | HULL ROAD | 4160 Fences | Lost Cntl B Bend-Lost | 100 | Centre line 2-way | Curved | Wet | None | Twilight Heavy rain Car/Wagon |
| \$116,000 Minor Crash | 1 Yes | 0 | 0 | 1 | 0 2013/2014 | 2014 May 29 2014 1: | 7:40 Thursday | May No | | Onewhero Counties/N Te Kohangi Waikato Ri No | FROST ROAD | 2200 Ditches | Lost Cntl B Bend-Lost (| 100 | Centre line 2-way | | | Null | Overcast Fine Car/Wagon |
| \$40,900 Non-Injury Crash \$116,000 Minor Crash | 1 Yes 1 Yes | 0 | 0 | 0 | 1 2013/2014 0 2013/2014 | 2014 Apr 4 2014 12: 2014 Feb 22 2014 12 | 8:30 Friday 17:40 Saturday | April No February Yes | | Onewhero Counties/N Onewhero Waikato Ri No Onewhero Counties/N Port Waika Waikato Ri No | RIVER ROAD COROLIRNE PLACE | 3100 Fences 630 Ditches | Lost Cntl B Bend-Lost (Lost Cntl B Bend-Lost (| 100 | Centre line 2-way Centre line 2-way | | | Null | Bright sun Fine Car/Wagon Overcast Fine SUV |
| \$6,071,000 Fatal Crash | 1 Yes | 1 | 0 | 0 | 0 2013/2014 | 2014 Jan 21 2014 12 | 10:03 Tuesday | January No | | Onewhero Counties/N Onewhero Waikato Ri No | FROST ROAD | 1380 Cliffs Poles | Lost Cntl B Bend-Lost | 100 | Centre line 2-way | | | None | Overcast Light rain Van |
| \$116,000 Minor Crash | 1 Yes | 0 | 0 | 1 | 0 2013/2014 | 2014 Jan 21 2014 12 | 8:15 Tuesday | | | Onewhero Counties/N Onewhero Waikato Rr No | FROST ROAD | 1500 Ditches | Lost Cntl B Bend-Lost (| 100 | Centre line 2-way | | | Null | Overcast Fine Car/Wagon |
| \$116,000 Minor Crash \$116,000 Minor Crash | 1 Yes 1 Yes | 0 | 0 | 1 | 0 2013/2014 0 2014/2015 | 2014 Apr 9 2014 12: 2014 Sep 4 2014 12: | 6:55 Wednesd | la April No September No | | Onewhero Counties/N Onewhero Waikato Ri No Onewhero Counties/N Port Waika Waikato Ri No | FROST ROAD KLONDYKE ROAD | 1550 Cliffs Ditches 770 | Lost Cntl B Bend-Lost (Lost Cntl B Bend-Lost (| 100 100 | Centre line 2-way 55 Centre line 2-way | | | None None | Twilight Light rain Car/Wagon Dark Heavy rain Car/Wagon |
| \$40,900 Non-Injury Crash | 1 Yes | 0 | 0 | 0 | 1 2014/2015 | 2014 Sep 4 2014 12: 2014 Dec 28 2014 12 | 20:30 Sunday | December Yes | Christmas New Year | Onewhero Counties/N Onewhero Waikato Rt No | FROST ROAD | 1200 Cliffs Ditches | Lost Cntl B Bend-Lost (| 100 | Centre line 2-way | Curved | | None | Twilight Light rain Car/Wagon |
| \$116,000 Minor Crash | 1 Yes | 0 | 0 | 1 | 0 2014/2015 | 2014 Dec 6 2014 12: | 21:46 Saturday | December Yes | | Onewhero Counties/N Port Waika Waikato Rr No | KLONDYKE ROAD | 2000 Fences Ditches | Lost Cntl B Bend-Lost | 100 | Centre line 2-way | Curved | Dry | None | Dark Fine Car/Wagon |
| \$116,000 Minor Crash | 1 Yes | 0 | 0 | 1 | 0 2014/2015 | 2014 Oct 20 2014 12 | 9:55 Monday | October No | | Onewhero Counties/N Onewhero Waikato Ri No | RIVER ROAD | 1400 Poles Ditches | Lost Cntl B Bend-Lost (| 100 | Centre line 2-way | | | Null | Overcast Heavy rain Truck |
| \$40,900 Non-Injury Crash \$115.000 Minor Crash | 1 No 1 Yes | 0 | 0 | 1 | 1 2014/2015 0 2014/2015 | 2014 Dec 1 2014 12: 2015 Feb 22 2015 12 | 7:10 Monday 9:30 Sunday | December No February Yes | | Onewhero Counties/N Port Waika Waikato Ri No Onewhero Counties/N Onewhero Waikato Ri No | KLONDYKE ROAD FROST ROAD | 2020 Cliffs Ditches 600 Cliffs | Lost Cntl/S Straight-Lo Lost Cntl B Bend-Lost (| 80 100 | Centre line 2-way Centre line 2-way | | | Null | Bright sun Fine Car/Wagon Overcast Light rain Car/Wagon |
| \$115,000 Minor Crash | 1 Yes | ō | 0 | 1 | 0 2014/2015 | 2015 May 5 2015 12 | 20:30 Tuesday | | | Onewhero Counties/N Te Kohangi Waikato Ri No | KOHANGA ROAD | 170 | Lost Cntl B Bend-Lost | 100 | Centre line 2-way | | | Null | Bright sun Fine Car/Wagon |
| \$39,000 Non-Injury Crash | 1 Yes | 0 | 0 | 0 | 1 2014/2015 | 2015 Feb 4 2015 12: | 19:00 Wednesd | | | Onewhero Counties/N Port Waika Waikato Rr No | KLONDYKE ROAD | 770 Cliffs | Lost Cntl B Bend-Lost (| 100 | 55 Centre line 2-way | | | None | Dark Light rain Car/Wagon |
| \$115,000 Minor Crash \$115,000 Minor Crash | 1 Yes 1 Yes | 0 | 0 | 1 | 0 2014/2015 1 2014/2015 | 2015 Mar 5 2015 12 2015 Feb 6 2015 12: | 9:45 Thursday 3:11 Friday | March No February No | | Onewhero Counties/N Onewhero Waikato Ri No Onewhero Counties/N Te Kohangi Waikato Ri No | RIVER ROAD HULL ROAD | 3000 Fences Other 1000 Cliffs | Lost Cntl B Bend-Lost (Lost Cntl B Bend-Lost (| 100 | Centre line 2-way Centre line 2-way | | | Null None | Bright sun Fine Car/Wagon Dark Light rain Car/Wagon |
| \$676,000 Wilnor Crash | 2 Yes | 0 | 2 | 0 | 0 2014/2015 | 2015 Peb 6 2015 12: 2015 May 19 2015 1: | 11:34 Tuesday | May No | | Onewhero Counties/N Port Waika Waikato Ri No | KLONDYKE ROAD | 2700 CIITS | Head On C Bend-Lost (| 100 | 45 Centre line 2-way | | | Null | Overcast Light rain Car/Wagon |
| \$6,069,000 Fatal Crash | 1 Yes | 1 | 0 | 0 | 0 2015/2016 | 2015 Sep 24 2015 12 | 21:00 Thursday | | | Onewhero Counties/N Port Waika Waikato Rr No | KLONDYKE ROAD | 770 Water | Lost Cntl B Bend-Lost (| 100 | 55 Centre line 2-way | | | None | Dark Light rain Car/Wagon |
| \$39,000 Non-Injury Crash | 1 No | 0 | 0 | 0 | 1 2015/2016 | 2015 Dec 26 2015 12 | | December Yes | Christmas New Year | Onewhero Counties/N Onewhero Waikato R No | RIVER ROAD COBOURNE PLACE | 2000 Trees | Obstructio Rear end/o | 100 | Centre line 2-way | | | Null | Overcast Null Other |
| \$676,000 Serious Crash \$687,000 Serious Crash | 1 Yes 1 Yes | 0 | 1 | 1 | 0 2015/2016 0 2015/2016 | 2015 Oct 4 2015 12: 2016 Mar 12 2016 12 | 0:10 Sunday 23:00 Saturday | October Yes March Yes | | Onewhero Counties/N Port Waika Waikato Ri No Onewhero Counties/N Te Kohangi Waikato Ri No | HULL ROAD | 650 Traffic Sign | Lost Cntl B Bend-Lost (Lost Cntl B Bend-Lost (| 80 100 | Centre line 2-way Centre line 2-way | | | None None | Dark Fine Car/Wagon Dark Fine Car/Wagon |
| \$41,200 Non-Injury Crash | 1 Yes | 0 | 0 | 0 | 1 2015/2016 | 2016 May 31 2016 1 | 14:20 Tuesday | May No | | Onewhero Counties/N Onewhero Waikato Rr No | FROST ROAD | 200 Cliffs Fences | Lost Cntl B Bend-Lost | 100 | Centre line 2-way | Curved | Wet | Null | Overcast Heavy rain Car/Wagon |
| \$102,000 Minor Crash \$112,000 Minor Crash | 2 Yes | Ö | 0 | 1 | 1 2015/2016 | 2016 Jan 24 2016 12 2016 Apr 3 2016 12 | 14:15 Sunday | January Yes | | Onewhero Counties/N Te Kohangi Waikato Ri Yes | KOHANGA ROAD FROST ROAD | 1200 Fences | Xing Not Ti Crossing/Ti | 70 | Centre line 2-way | | | Off | Bright sun Fine Van |
| \$112,000 Minor Crash \$41,200 Non-Injury Crash | 1 Yes 1 Yes | 0 | 0 | 1 | 0 2015/2016 1 2015/2016 | 2016 Apr 3 2016 12: 2016 May 19 2016 1. | 10:13 Sunday 6:30 Thursday | April Yes May No | | Onewhero Counties/N Onewhero Waikato Ri No Onewhero Counties/N Onewhero Waikato Ri No | FROST ROAD FROST ROAD | 1200 Fences 1300 Ditches | Lost Cntl B Bend-Lost (Lost Cntl/S Straight-Lo | 100 | Centre line 2-way Centre line 2-way | | | Null | Overcast Heavy rain Car/Wagon Dark Fine Car/Wagon |
| \$41,200 Non-Injury Crash | 1 Yes | ō | 0 | 0 | 1 2015/2016 | 2016 May 1 2016 12 | 18:07 Sunday | May Yes | | Onewhero Counties/N Onewhero Waikato Ri No | FROST ROAD | 1300 Cliffs | Lost Cntl B Bend-Lost | 100 | Centre line 2-way | | | None | Dark Light rain Car/Wagon |
| \$41,200 Non-Injury Crash | 1 Yes | 0 | 0 | 0 | 1 2016/2017 | 2016 Jul 5 2016 12:0 | 9:14 Tuesday | July No | | Onewhero Counties/N Onewhero Waikato Rr No | RIVER ROAD | 650 Poles | Lost Cntl/S Straight-Lo | 100 | Centre line 2-way | | | Null | Overcast Fine SUV |
| \$41,200 Non-Injury Crash \$687,000 Serious Crash | 1 Yes 1 Yes | 0 | 0 | 0 | 1 2016/2017 0 2016/2017 | 2016 Sep 7 2016 12: 2016 Aug 20 2016 12 | 17:45 Wednesd 14:20 Saturday | | | Onewhero Counties/N Onewhero Waikato Ri No Onewhero Counties/N Te Kohangi Waikato Ri No | RIVER ROAD KOHANGA ROAD | 3080 Ditches 250 Embankme Ditches | Lost Cntl B Bend-Lost (Lost Cntl B Bend-Lost (| 100 | Centre line 2-way Centre line 2-way | Curved | | None None | Twilight Light rain Car/Wagon Overcast Fine Car/Wagon |
| \$112,000 Minor Crash | 1 Yes | 0 | 0 | 1 | 0 2016/2017 | 2016 Oct 15 2016 12 | 18:15 Saturday | | | Onewhero Counties/N Onewhero Waikato Ri No | HIGHWAY 22 | 2820 Cliffs Ditches | Lost Cntl B Bend-Lost (| 100 | Centre line 2-way | | | Null | Bright sun Fine Car/Wagon |
| \$112,000 Minor Crash | 1 Yes | 0 | 0 | 1 | 0 2016/2017 | 2016 Nov 19 2016 17 | | November Yes | | Onewhero Counties/N Port Waika Waikato Rr No | KLONDYKE ROAD | 640 Cliffs | Lost Cntl B Bend-Lost (| 100 | 55 Centre line 2-way | | | Null | Overcast Light rain Van |
| \$41,200 Non-Injury Crash | 1 No | 0 | 0 | 0 | 1 2016/2017 1 2016/2017 | 2016 Sep 9 2016 12: 2016 Dec 10 2016 12 | 12:00 Friday | September No | | Onewhero Counties/N Onewhero Waikato Ri No Onewhero Counties/N Port Waika Waikato Ri No | FROST ROAD HULL ROAD | 1770 Embankme Fences 4240 | Lost Cntl/S Straight-Lo Lost Cntl B Bend-Lost (| 100 100 | Centre line 2-way 45 Centre line 2-way | | | Null | Bright sun Fine SUV |
| \$41,200 Non-Injury Crash \$41,200 Non-Injury Crash | 1 Yes 2 Yes | 0 | 0 | 0 | 2 2016/2017 | 2016 Dec 10 2016 12 2016 Oct 1 2016 12: | 20:30 Saturday | December Yes October Yes | | Onewhero Counties/N Port Waika Waikato Ri No Onewhero Counties/N Onewhero Waikato Ri No | HIGHWAY 22 | 4240 1140 | Overtaking Overtaking | 100 | 45 Centre line 2-way Centre line 2-way | | | None | Overcast Light rain Car/Wagon Dark Fine SUV |
| \$41,100 Non-Injury Crash | 1 Yes | ō | 0 | 0 | 1 2016/2017 | 2017 Jan 15 2017 12 | 18:20 Sunday | January Yes | | Onewhero Counties/N Onewhero Waikato Rr No | FROST ROAD | 1400 Cliffs | Lost Cntl B Bend-Lost | 100 | Centre line 2-way | Curved | | None | Overcast Light rain Car/Wagon |
| \$41,100 Non-Injury Crash | 1 Yes | 0 | 0 | 0 | 1 2016/2017 | 2017 Jan 14 2017 12 | 23:15 Saturday | | | Onewhero Counties/N Port Waika Waikato Rr No | KLONDYKE ROAD | 760 | Lost Cntl B Bend-Lost (| 100 | 55 Centre line 2-way | | | None | Dark Fine Car/Wagon |
| \$106,000 Minor Crash \$41,100 Non-Injury Crash | 1 Yes 1 Yes | 0 | 0 | 2 | 0 2016/2017 1 2016/2017 | 2017 Feb 13 2017 12 2017 Jan 5 2017 12 | 19:40 Monday 20:00 Thursday | February No January No | | Onewhero Counties/N Onewhero Waikato Ri No Onewhero Counties/N Onewhero Waikato Ri No | FROST ROAD RIVER ROAD | 1450 Embankme Fences 1050 Trees | Lost Cntl B Bend-Lost (Lost Cntl B Bend-Lost (| 100 100 | Centre line 2-way Centre line 2-way | | | Null None | Overcast Light rain Car/Wagon Twilight Fine Car/Wagon |
| \$41,100 Non-Injury Crash | 1 Yes | 0 | 0 | 0 | 1 2016/2017 | 2017 May 7 2017 12 | 3:30 Sunday | May Yes | | Onewhero Counties/N Port Waika Waikato Rr No | KLONDYKE ROAD | 1090 Cliffs | Lost Cntl B Bend-Lost (| 100 | Centre line 2-way | | | None | Dark Fine Van |
| \$41,100 Non-Injury Crash | 2 Yes | 0 | 0 | 0 | 2 2016/2017 | 2017 Feb 7 2017 12: | 7:45 Tuesday | February No | | Onewhero Counties/N Onewhero Waikato Rr No | FROST ROAD | 1440 Fences Ditches | Head On C Bend-Lost (| 100 | Centre line 2-way | Curved | | Null | Overcast Light rain Car/Wagon |
| \$106,000 Minor Crash \$41,100 Non-Injury Crash | 1 Yes 2 Yes | 0 | 0 | 1 | 0 2016/2017 | 2017 Jan 6 2017 12: 2017 Feb 14 2017 12 | 5:00 Friday 10:10 Tuesday | January No February No | | Onewhero Counties/N Port Waika Waikato Ri No Onewhero Counties/N Onewhero Waikato Ri No | COBOURNE PLACE FROST ROAD | 2350 Trees 1450 | Lost Cntl B Bend-Lost (Head On C Bend-Lost (| 100 | Centre line 2-way Centre line 2-way | | | None Null | Dark Fine Car/Wagon Overcast Light rain Car/Wagon |
| \$41,100 Non-Injury Crash | 1 Yes | 0 | 0 | 0 | 1 2016/2017 | 2017 Pet 14 2017 12: | 7:20 Tuesday | April No | | Onewhero Counties/N Onewhero Waikato Ri No | FROST ROAD | 1510 Fences | Lost Cntl B Bend-Lost (| 100 | 65 Centre line 2-way | | | None | Overcast Light rain Car/Wagon |
| \$41,100 Non-Injury Crash | 1 Yes | Ö | 0 | 0 | 1 2016/2017 | 2017 May 18 2017 1. | 8:45 Thursday | | | Onewhero Counties/N Onewhero Waikato Rt No | FROST ROAD | 150 Traffic Sign | Lost Cntl B Bend-Lost (| 100 | 75 Centre line 2-way | | | None | Overcast Light rain Car/Wagon |
| \$41,100 Non-Injury Crash \$106.000 Minor Crash | 1 Yes 2 Yes | 0 | 0 | 0 | 1 2016/2017 0 2017/2018 | 2017 May 26 2017 1: 2017 Nov 11 2017 1: | 19:30 Friday 7:48 Saturday | May Yes November Yes | | Onewhero Counties/N Port Waika Waikato Ri No Onewhero Counties/N Onewhero Waikato Ri No | COBOURNE PLACE FROST ROAD | 1360 Water 740 | Lost Cntl B Bend-Lost (Head On C Bend-Lost (| 100 100 | Centre line 2-way Centre line 2-way | | | None Null | Dark Fine Car/Wagon Bright sun Fine Van |
| \$41,100 Non-Injury Crash | 1 No | 0 | 0 | 0 | 1 2017/2018 | 2017 Nov 11 2017 12 2017 Aug 12 2017 12 | 6:00 Saturday | | | Onewhero Counties/N Port Waika Waikato Rt No | HULL ROAD | 3640 Animals | Obstructio Rear end/o | 100 | Centre line 2-way | | | None | Bright sun Fine Van Dark Fine Car/Wagon |
| \$106,000 Minor Crash | 1 Yes | ō | ō | 3 | 0 2017/2018 | 2017 Nov 16 2017 12 | 21:56 Thursday | November No | | Onewhero Counties/N Port Waika Waikato Rr No | KLONDYKE ROAD | 740 Embankme Water | Lost Cntl B Bend-Lost (| 100 | 55 Centre line 2-way | Curved | Wet | Off | Dark Fine Van |
| \$668,000 Serious Crash | 1 Yes | 0 | 1 | 0 | 0 2017/2018 | 2017 Dec 25 2017 12 | 16:55 Monday | December No | Christmas New Year | Onewhero Counties/N Port Waika Waikato Rr No | KLONDYKE ROAD | 800 Cliffs Trees | Lost Cntl/S Straight-Lo | 100 | Centre line 2-way | | | Null | Bright sun Fine Van |
| \$41,100 Non-Injury Crash \$106.000 Minor Crash | 1 Yes 1 Yes | 0 | 0 | 1 | 1 2017/2018 0 2017/2018 | 2017 Jul 15 2017 12: 2017 Oct 18 2017 12 | 6:30 Saturday 6:30 Wednesd | | | Onewhero Counties/N Port Waika Waikato Ri No Onewhero Counties/N Onewhero Waikato Ri No | KLONDYKE ROAD FROST ROAD | 2300 Animals 2470 Fences | Obstructio Rear end/o Lost Cntl B Bend-Lost (| 100 | Centre line 2-way Centre line 2-way | | | None Null | Dark Light rain Van Overcast Light rain Car/Wagon |
| \$41,100 Non-Injury Crash | 1 Yes | ō | ō | 0 | 1 2017/2018 | 2017 Jul 25 2017 12: | 14:45 Tuesday | | | Onewhero Counties/N Te Kohangi Waikato Ri No | HULL ROAD | 670 Ditches | Lost Cntl B Bend-Lost | 100 | Centre line 2-way | | | Null | Overcast Light rain Car/Wagon |
| \$41,100 Non-Injury Crash \$41,100 Non-Injury Crash | 1 Yes 1 Yes | 0 | 0 | 0 | 1 2017/2018 1 2017/2018 | 2017 Aug 13 2017 12 2017 Dec 22 2017 12 | 19:20 Sunday 11:01 Friday | August Yes | | Onewhero Counties/N Onewhero Waikato Ri No Onewhero Counties/N Onewhero Waikato Ri No | RIVER ROAD FROST ROAD | 3100 Ditches 2940 | Lost Cntl B Bend-Lost (Lost Cntl B Bend-Lost (| 100 100 | Centre line 2-way Centre line 2-way | | | None Null | Dark Heavy rain Car/Wagon Overcast Mist or Fox Car/Wagon |
| \$41,100 Non-Injury Crash \$106,000 Minor Crash | 1 Yes 1 Yes | 0 | 0 | 1 | 1 2017/2018 0 2017/2018 | 2017 Dec 22 2017 12 2018 Feb 22 2018 12 | 11:01 Friday 13:07 Thursday | December No February No | | Onewhero Counties/N Onewhero Waikato Ri No Onewhero Counties/N Onewhero Waikato Ri No | FROST ROAD FROST ROAD | 2940 3120 Cliffs Ditches | Lost Cntl B Bend-Lost (Lost Cntl B Bend-Lost (| 100 | Centre line 2-way Centre line 2-way | Curved | | Null | Overcast Mist or Fog Car/Wagon Bright sun Fine Car/Wagon |
| \$106,000 Minor Crash | 1 Yes | 0 | ō | 1 | 0 2017/2018 | 2018 Feb 28 2018 12 | 9:23 Wednesd | la February No | | Onewhero Counties/N Onewhero Waikato Rr No | HIGHWAY 22 | 2840 Poles | Lost Cntl B Bend-Lost | 100 | Centre line 2-way | | Dry | Null | Bright sun Fine Car/Wagon |
| \$41,100 Non-Injury Crash | 1 Yes | 0 | 0 | 0 | 1 2017/2018 | 2018 Jan 5 2018 12: | 11:45 Friday | January No | | Onewhero Counties/N Onewhero Waikato Ri No | FROST ROAD | 1450 Ditches | Lost Cntl B Bend-Lost | 100 | 65 Centre line 2-way | | | Null | Overcast Heavy rain Car/Wagon |
| \$41,100 Non-Injury Crash \$668,000 Serious Crash | 1 Yes 2 Yes | 0 | 1 | 2 | 1 2017/2018 0 2017/2018 | 2018 Feb 9 2018 12: 2018 Jan 23 2018 12 | 10:30 Friday 7:05 Tuesday | February No January No | | Onewhero Counties/N Onewhero Waikato Ri No Onewhero Counties/N Onewhero Waikato Ri No | FROST ROAD FROST ROAD | 1410 Embankments 730 | Lost Cntl B Bend-Lost (Head On C Bend-Lost (| 100 100 | 65 Centre line 2-way Centre line 2-way | | | Null | Overcast Light rain Car/Wagon Overcast Light rain Car/Wagon |
| \$106,000 Minor Crash | 1 Yes | ō | 0 | 1 | 0 2017/2018 | 2018 Feb 3 2018 12: | 14:23 Saturday | February Yes | | Onewhero Counties/N Onewhero Waikato Rr No | RIVER ROAD | 3060 Ditches | Lost Cntl B Bend-Lost (| 100 | Centre line 2-way | Curved | Wet | Null | Overcast Heavy rain Car/Wagon |
| \$668,000 Serious Crash | 1 Yes | 0 | 4 | 1 | 0 2018/2019 | 2018 Oct 8 2018 12: | 18:10 Monday | October No | | Onewhero Counties/N Port Waika Waikato Rr No | COBOURNE PLACE | 2180 | Lost Cntl B Bend-Lost (| 100 | 45 Centre line 2-way | | | Null | Bright sun Fine Car/Wagon |
| \$41,100 Non-Injury Crash \$41,100 Non-Injury Crash | 1 Yes 1 Yes | 0 | 0 | 0 | 1 2018/2019 | 2018 Dec 4 2018 12: 2018 Oct 29 2018 12 | 7:20 Tuesday 21:10 Monday | December No October No | | Onewhero Counties/N Onewhero Waikato Ri No Onewhero Counties/N Onewhero Waikato Ri No | FROST ROAD | 148 Fences 2780 Animals | Lost Cntl B Bend-Lost (Obstruction Rear end/o | 100 | 65 No passing 2-way Centre line 2-way | | | Off None | Overcast Light rain Car/Wagon Dark Fine Car/Wagon |
| \$41,100 Non-Injury Crash | 1 Yes | 0 | 0 | 0 | 3 2018/2019 | 2018 Dec 25 2018 12 | 16:50 Tuesday | December No | Christmas New Year | Onewhero Counties/N Onewhero Waikato Ri No | FROST ROAD | 740 Fences | Lost Cntl B Bend-Lost | 100 | Centre line 2-way | | | None | Overcast Light rain SUV |
| \$41,100 Non-Injury Crash | 1 Yes | Ö | 0 | 0 | 1 2018/2019 | 2019 Jan 24 2019 12 | 9:00 Thursday | | | Onewhero Counties/N Onewhero Waikato Rt No | FROST RD | 1472 Cliffs | Lost Cntl B Bend-Lost (| 100 | 65 No passing 2-way | | | None | Overcast Light rain Car/Wagon |
| \$106,000 Minor Crash \$6,069,000 Fatal Crash | 1 Yes 6 Yes | 0 | 0 | 1 | 1 2018/2019 5 2018/2019 | 2019 Feb 6 2019 12: 2019 Jun 3 2019 12: | 9:52 Wednesd 14:15 Monday | | Queens Birthday | Onewhero Counties/N Te Kohangi Waikato Ri No Onewhero Counties/N Port Waika Waikato Ri No | KOHANGA STORE ROA HULL ROAD | 125 Cliffs 4215 Ditches | Lost Cntl B Bend-Lost (Lost Cntl B Bend-Lost (| 100 | Centre line 2-way 45 No passing 2-way | Curved | | None None | Bright sun Fine Car/Wagon Bright sun Fine Motorcycle |
| \$106,000 Minor Crash | 1 No | 0 | 0 | 2 | 0 2018/2019 | 2019 Mar 8 2019 12 | 8:20 Friday | March No | Queens birtinay | Onewhero Counties/N Onewhero Waikato Ri No | FROST ROAD | 370 Embankme Trees | Lost Cntl/S Straight-Lo | 100 | No passing 2-way | Straight | | Off | Overcast Fine SUV |
| \$106,000 Minor Crash | 1 Yes | 0 | 0 | 1 | 0 2019/2020 | 2019 Oct 19 2019 12 | 15:31 Saturday | October Yes | | Onewhero Counties/N Port Waika Waikato Rr No | COBURNE PLACE | 1400 Trees | Lost Cntl B Bend-Lost | 100 | Centre line 2-way | Curved | Dry | None | Overcast Fine Motorcycle |
| \$668,000 Serious Crash | 1 Yes | 0 | 1 | 0 | 1 2019/2020 | 2019 Oct 13 2019 12 | 6:30 Sunday | October Yes | Labour Wester | Onewhero Counties/N Onewhero Waikato Rt No | RIVER ROAD FROST ROAD | 1710 Trees | Lost Cott/S Straight Lo | 80 | Centre line 2-way | | | None Off | Twilight Fine Ute |
| \$668,000 Serious Crash \$106.000 Minor Crash | 1 Yes 2 Yes | 0 | 0 | 3 | 0 2019/2020 1 2019/2020 | 2019 Oct 27 2019 12 2019 Sep 7 2019 12: | 14:50 Sunday 12:30 Saturday | October Yes September Yes | Labour Weekend | Onewhero Counties/N Onewhero Waikato Ri No Onewhero Counties/N Onewhero Waikato Ri No | FROST ROAD FROST ROAD | 1313 Ditches 1910 Fences | Lost Cntl/S Straight-Lo Overtaking Overtaking | 100 100 | Centre line 2-way Centre line 2-way | | | Off None | Bright sun Fine Car/Wagon Overcast Fine Ute |
| \$41,100 Non-Injury Crash | 1 Yes | ō | 0 | 0 | 1 2019/2020 | 2019 Dec 4 2019 12: | 14:20 Wednesd | la December No | | Onewhero Counties/N Port Waika Waikato Rr No | KLONDYKE ROAD | 1368 Ditches Drainage | S Lost Cntl B Bend-Lost (| 100 | Centre line 2-way | Curved | Dry | None | Bright sun Fine Van |
| \$626,000 Serious Crash | 2 Yes | 0 | 1 | 1 | 2 2019/2020 | 2019 Nov 16 2019 12 | | November Yes | | Onewhero Counties/N Port Waika Waikato Rr No | COBOURNE PLACE | 650 Cliffs | Head On C Bend-Lost | 60 | Centre line 2-way | Curved | | Off | Overcast Fine Car/Wagon |
| \$41,100 Non-Injury Crash \$41,100 Non-Injury Crash | 1 Yes | 0 | 0 | 0 | 1 2019/2020 | 2019 Oct 16 2019 12 2019 Aug 13 2019 12 | 7:30 Wednesd 1:10 Tuesday | la October No August No | | Onewhero Counties/N Onewhero Waikato Ri No Onewhero Counties/N Port Waika Waikato Ri No | RIVER ROAD KLONDYKE ROAD | 1805 Ditches 295 Trees Ditches | Lost Cntl B Bend-Lost (| 100 | Centre line 2-way Nil 2-way | | | None None | Bright sun Fine Car/Wagon Dark Fine Car/Wagon |
| \$106,000 Minor Crash | 1 Yes 1 Yes | 0 | 0 | 1 | 0 2019/2020 | 2019 Aug 13 2019 12 2020 Feb 12 2020 12 | 1:10 Tuesday 15:11 Wednesd | | | Onewhero Counties/N Port Waika Waikato Ri No Onewhero Counties/N Port Waika Waikato Ri No | HULL ROAD | 4251 Ditches | Lost Cntl/S Straight-Lo Lost Cntl B Bend-Lost (| 100 | 45 Centre line 2-way | | | None | Bright sun Fine Car/Wagon Bright sun Fine Motorcycle |
| \$106,000 Minor Crash | 1 Yes | 0 | 0 | 1 | 0 2019/2020 | 2020 May 1 2020 12 | 9:34 Friday | May No | | Onewhero Counties/N Te Kohangi Waikato Ri No | WAIRAU AVENUE | 673 Cliffs | Lost Cntl B Bend-Lost | 100 | Centre line 2-way | Curved | Dry | None | Overcast Fine Car/Wagon |
| \$41,100 Non-Injury Crash \$41,100 Non-Injury Crash | 1 Yes | 0 | 0 | 0 | 1 2019/2020 1 2019/2020 | 2020 Feb 22 2020 12 2020 Jun 29 2020 12 | 9:08 Saturday 18:00 Monday | February Yes | | Onewhero Counties/N Onewhero Waikato Rt No | RIVER ROAD FROST ROAD | 1080 Cliffs Drainage 2416 Poles | S Lost Cntl B Bend-Lost (Lost Cntl B Bend-Lost (| 100 | Centre line 2-way | Curved | | None None | Overcast Light rain Car/Wagon Dark Fine Car/Wagon |
| \$41,100 Non-Injury Crash \$106,000 Minor Crash | 1 No 2 Yes | 0 | 0 | 1 | 1 2019/2020 1 2019/2020 | 2020 Jun 29 2020 12 2020 Jun 22 2020 12 | 18:00 Monday 17:27 Monday | June No June No | | Onewhero Counties/N Onewhero Waikato Ri No Onewhero Counties/N Onewhero Waikato Ri No | FROST ROAD FROST ROAD | 2416 Poles 66 | Lost Cntl B Bend-Lost (Head On C Bend-Lost (| 100 | Nil 2-way Centre line 2-way | Curved Curved | | None None | Dark Fine Car/Wagon Twilight Fine Car/Wagon |
| \$41,100 Non-Injury Crash | 2 No | 0 | 0 | 0 | 2 2019/2020 | 2020 Jan 13 2020 12 | 3:00 Monday | January Yes | | Onewhero Counties/N Port Waika Waikato Rr No | HULL ROAD | 2266 Parked vehicle | Obstructio Rear end/o | 100 | Centre line 2-way | Curved | Dry | On | Dark Mist or Fox Left scene |
| \$6,069,000 Fatal Crash | 1 No | 1 | 0 | 0 | 0 2019/2020 | 2020 Apr 24 2020 12 | 4:00 Friday | April No | | Onewhero Counties/N Port Waika Waikato Rt No | HULL ROAD RIVER ROAD | 4311 Animals Drainage 460 | S Obstructio Rear end/o | 100 | No passing 2-way | | | None | Dark Fine Motorcycle |
| \$41,100 Non-Injury Crash \$106,000 Minor Crash | 1 Yes 1 Yes | 0 | 0 | 1 | 1 2019/2020 0 2019/2020 | 2020 May 5 2020 12 2020 Mar 20 2020 13 | 10:00 Tuesday 1:00 Friday | May No March No | | Onewhero Counties/N Onewhero Waikato Ri No Onewhero Counties/N Onewhero Waikato Ri No | RIVER ROAD KOHANGA ROAD | 460 1699 | Lost Cntl B Bend-Lost (Lost Cntl/S Straight-Lo | 100 | Centre line 2-way Centre line 2-way | | | None None | Overcast Light rain Truck Dark Fine Van |
| | | - | • | | | | | | | | | ** | , | | | | | | |

| \$106,000 Minor Crash | 1 Yes | 0 | 0 | 1 | 0 2019/2020 | 2020 Apr 12 2020 12 | | April Yes | Easter | Onewhero Counties/N Te Kohangi Waikato Ri No | HULL ROAD | 220 Cliffs Dite | | 100 | Centre line 2-way | | Vet None | | Heavy rain Car/ | |
|---|----------------|-----------------------------|-------------|------------|---------------------|----------------------------|-----------------------|--------------------|--------------------------|--|----------------|---------------------|----------------------------------|-----|----------------------|------------|----------|----------|--------------------|----------|
| \$106,000 Minor Crash | 1 Yes | 0 | 0 | 1 | 2 2020/2021 | 2020 Dec 3 2020 12: | 12:28 Thursday | December No | | Onewhero Counties/N Onewhero Waikato Rr No | FROST ROAD | 2530 Cliffs | Lost Cntl B Bend-Lost (| 100 | Centre line 2-way | | Dry None | Overca | | ır/Wagon |
| \$41,100 Non-Injury Crash | 1 Yes | 0 | 0 | 0 | 3 2020/2021 | 2020 Nov 24 2020 12 | | November No | | Onewhero Counties/N Port Waika Waikato Rr No | KLONDYKE ROAD | 23 Fences | Lost Cntl B Bend-Lost (| 100 | Centre line 2-way | | Vet None | Overca | | |
| \$106,000 Minor Crash | 1 Yes | 0 | 0 | 2 | 0 2020/2021 | 2020 Nov 5 2020 12 | 20:00 Thursday | November No | | Onewhero Counties/N Onewhero Waikato Rr No | FROST ROAD | 2520 Ditches Clif | s Lost Cntl B Bend-Lost | 100 | No passing 2-way | Curved \ | Vet None | Dark | Light rain Car/ | r/Wagon |
| \$41,100 Non-Injury Crash | 1 Yes | 0 | 0 | 0 | 1 2020/2021 | 2020 Sep 2 2020 12: | 23:30 Wednesday | | | Onewhero Counties/N Onewhero Waikato Rr No | FROST ROAD | 1226 Animals | Obstructio Rear end/o | 100 | 75 No passing 2-way | | Dry None | Dark | | ır/Wagon |
| \$668,000 Serious Crash | 1 Yes | 0 | 1 | 0 | 0 2020/2021 | 2020 Nov 16 2020 12 | 7:26 Monday | November No | | Onewhero Counties/N Onewhero Waikato Rr No | RIVER ROAD | 503 Ditches Tre | es Lost Cntl/S Straight-Lo | 100 | Centre line 2-way | Straight [| Dry None | Bright : | sun Fine SUV | .V |
| \$41,100 Non-Injury Crash | 1 Yes | 0 | 0 | 0 | 1 2020/2021 | 2020 Sep 2 2020 12: | 19:19 Wednesday | | | Onewhero Counties/N Onewhero Waikato Rr No | FROST ROAD | 1040 Animals | Obstructio Rear end/o | 100 | Centre line 2-way | | Dry None | Dark | | ır/Wagon |
| \$106,000 Minor Crash | 1 Yes | 0 | 0 | 1 | 1 2020/2021 | 2020 Jul 25 2020 12: | 23:50 Saturday . | Iuly Yes | | Onewhero Counties/N Onewhero Waikato Rr No | RIVER ROAD | 2819 Bridges/Tunnel | Lost Cntl B Bend-Lost | 100 | Centre line 2-way | Curved \ | Vet None | . Dark | Fine Car/ | ır/Wagon |
| \$41,100 Non-Injury Crash | 1 Yes | 0 | 0 | 0 | 1 2020/2021 | 2020 Oct 27 2020 12 | 3:35 Tuesday | October No | Labour Weekend | Onewhero Counties/N Onewhero Waikato Rr No | FROST ROAD | 1425 | Lost Cntl B Bend-Lost (| 100 | No passing 2-way | Curved [| ry None | Dark | Fine Car/ | ır/Wagon |
| \$41,100 Non-Injury Crash | 1 Yes | 0 | 0 | 0 | 1 2020/2021 | 2020 Oct 21 2020 12 | 8:25 Wednesday | | | Onewhero Counties/N Onewhero Waikato Rr No | FROST ROAD | 3055 Fences Dita | | 100 | Centre line 2-way | | Vet None | Overca | st Light rain Car/ | r/Wagon |
| \$106,000 Minor Crash | 1 Yes | 0 | 0 | 2 | 1 2020/2021 | 2021 Jan 28 2021 12 | 10:00 Thursday . | lanuary No | | Onewhero Counties/N Onewhero Waikato Rr No | FROST ROAD | 1005 Ditches | Lost Cntl/S Straight-Lo | 100 | Centre line 2-way | Straight \ | Vet None | Overca | st Light rain Car/ | r/Wagon |
| \$41,100 Non-Injury Crash | 1 Yes | 0 | 0 | 0 | 1 2020/2021 | 2021 Jan 31 2021 12 | 3:25 Sunday . | lanuary Yes | | Onewhero Counties/N Onewhero Waikato Rr No | RIVER ROAD | 2246 Poles | Lost Cntl/S Straight-Lo | 100 | Centre line 2-way | Straight [| ry None | Twiligh | t Fine Ute | e |
| \$106,000 Minor Crash | 1 Yes | 0 | 0 | 1 | 0 2020/2021 | 2021 Feb 5 2021 12: | 7:05 Friday | February No | | Onewhero Counties/N Onewhero Waikato Rr No | RIVER ROAD | 2760 Fences | Lost Cntl B Bend-Lost (| 100 | Nil 2-way | Curved \ | Vet None | Overca | st Fine Car/ | ır/Wagon |
| \$106,000 Minor Crash | 1 Yes | 0 | 0 | 1 | 1 2020/2021 | 2021 Mar 12 2021 12 | 15:50 Friday | March No | | Onewhero Counties/N Port Waika Waikato Rr No | COBOURNE PLACE | 1331 Drainage S Tre | es Lost Cntl/S Straight-Lo | 100 | Centre line 2-way | Straight [| Dry None | Bright | sun Fine Ute | e |
| \$106,000 Minor Crash | 1 Yes | 0 | 0 | 1 | 0 2020/2021 | 2021 Jun 6 2021 12: | 21:50 Sunday . | lune Yes | Queens Birthday | Onewhero Counties/N Onewhero Waikato Rr No | RIVER ROAD | 37 Ditches | Lost Cntl B Bend-Lost (| 100 | Centre line 2-way | Curved \ | Vet None | Dark | Light rain Ute | e |
| \$41,100 Non-Injury Crash | 1 Yes | 0 | 0 | 0 | 1 2020/2021 | 2021 Jun 5 2021 12: | 14:35 Saturday . | lune Yes | Queens Birthday | Onewhero Counties/N Port Waika Waikato Rr No | HULL ROAD | | oankme Lost Cntl B Bend-Lost | 100 | Centre line 2-way | Curved [| Dry None | Overca | st Fine Car/ | r/Wagon |
| \$41,100 Non-Injury Crash | 1 Yes | 0 | 0 | 0 | 3 2020/2021 | 2021 Jun 14 2021 12 | 9:00 Monday . | lune No | | Onewhero Counties/N Port Waika Waikato Rr No | KLONDYKE ROAD | 3898 Poles | Lost Cntl/S Straight-Lo | 100 | Centre line 2-way | Straight \ | Vet None | Overca | st Light rain Car/ | r/Wagon |
| \$41,100 Non-Injury Crash | 1 Yes | 0 | 0 | 0 | 1 2020/2021 | 2021 Jan 23 2021 12 | 11:00 Saturday . | lanuary Yes | | Onewhero Counties/N Port Waika Waikato Rr No | HULL ROAD | 2855 Embankments | Lost Cntl B Bend-Lost (| 100 | 35 Centre line 2-way | Curved \ | Vet None | Overca | st Light rain Car/ | r/Wagon |
| \$41,100 Non-Injury Crash | 1 Yes | 0 | 0 | 0 | 1 2020/2021 | 2021 Jan 25 2021 12 | 7:45 Monday . | lanuary No | | Onewhero Counties/N Port Waika Waikato Rr No | COBOURNE PLACE | 2030 | Lost Cntl B Bend-Lost | 100 | Centre line 2-way | Curved [| Dry None | Bright | sun Fine Van | n |
| \$106,000 Minor Crash | 1 Yes | 0 | 0 | 1 | 0 2021/2022 | 2021 Dec 23 2021 12 | 14:57 Thursday | December No | | Onewhero Counties/N Port Waika Waikato Rr No | COBOURNE PLACE | 1400 Trees | Lost Cntl B Bend-Lost (| 100 | 35 Centre line 2-way | Curved [| Dry None | Bright | sun Fine Car/ | ır/Wagon |
| \$41,100 Non-Injury Crash | 1 Yes | 0 | 0 | 0 | 1 2021/2022 | 2021 Nov 13 2021 12 | 15:00 Saturday | November Yes | | Onewhero Counties/N Onewhero Waikato Rr No | RIVER ROAD | 47 Ditches | Lost Cntl B Bend-Lost (| 100 | Centre line 2-way | Curved \ | Vet Off | Overca | st Light rain Car/ | r/Wagon |
| \$106,000 Minor Crash | 1 Yes | 0 | 0 | 1 | 0 2021/2022 | 2021 Aug 15 2021 12 | 0:08 Sunday | August Yes | | Onewhero Counties/N Port Waika Waikato Rr No | KLONDYKE ROAD | 1946 Trees | Lost Cntl B Bend-Lost (| 100 | Nil 2-way | Curved \ | Vet None | Dark | Mist or Fox Car/ | r/Wagon |
| \$106,000 Minor Crash | 1 Yes | 0 | 0 | 1 | 0 2021/2022 | 2021 Aug 16 2021 12 | 5:00 Monday | August Yes | | Onewhero Counties/N Te Kohangi Waikato Ri No | KOHANGA ROAD | 1590 Fences Sigh | it Rails Lost Cntl B Bend-Lost (| 100 | Centre line 2-way | Curved \ | Vet None | Dark | Light rain Car/ | r/Wagon |
| \$668,000 Serious Crash | 1 Yes | 0 | 1 | 1 | 2 2021/2022 | 2021 Jul 29 2021 12: | 13:22 Thursday . | Iuly No | | Onewhero Counties/N Te Kohangi Waikato Ri No | HULL ROAD | 180 Cliffs | Lost Cntl B Bend-Lost (| 100 | Centre line 2-way | Curved \ | Vet None | Overca | st Fine Car/ | ır/Wagon |
| \$41,100 Non-Injury Crash | 1 Yes | 0 | 0 | 0 | 1 2021/2022 | 2021 Sep 28 2021 12 | 14:20 Tuesday | September No | | Onewhero Counties/N Port Waika Waikato Rr No | COBOURNE PLACE | 745 Cliffs | Lost Cntl B Bend-Lost (| 100 | Centre line 2-way | Curved [| ry None | Bright | sun Fine Car/ | r/Wagon |
| \$106,000 Minor Crash | 1 No | 0 | 0 | 1 | 0 2021/2022 | 2021 Aug 30 2021 12 | 14:53 Monday | August No | | Onewhero Counties/N Onewhero Waikato Rr No | FROST ROAD | 740 Drainage S Clif | s Lost Cntl B Bend-Lost | 80 | No passing 2-way | Curved [| Dry None | Bright | sun Fine Car/ | r/Wagon |
| | DSI's= death/ | | | | | | | - | | | | | | | | | | - | | |
| ######### 10 years social cost of crashes | serious injury | fatal injuries serious inju | uries minor | r injuries | | | | | | | | | | | | | | | | |
| | 0 | 0 | 0 | 8 | 2012 | | | | | | | | | | | | | | | |
| | 0 | 0 | 0 | 7 | 2013 | | | | | | | | | | | | | | | |
| | 1 | 1 | 0 | 8 | 2014 | | | | | | | | | | | | | | | |
| | 4 | 1 | 3 | 7 | 2015 | | | | | | | | | | | | | | | |
| | 2 | 0 | 2 | 5 | 2016 | | | | | | | | | | | | | | | |
| | 1 | 0 | 1 | 9 | 2017 | | | | | | | | | | | | | | | |
| | 5 | 0 | 5 | 6 | 2018 worst year dea | aths/serious injuries | | | | | | | | | | | | | | |
| | 4 | 1 | 3 | 9 | 2019 | | | | | | | | | | | | | | | |
| | 2 | 1 | 1 | 9 | 2020 | | | | | | | | | | | | | | | |
| | 1 | ō | 1 | 10 | | severity from 2018 since s | afety works have been | installed (no pass | sing lines and barriers) | | | | | | | | | | | |
| | 1 | ō | 1 | 1 | 2022 (to 13.4.2022) | | , | | | | | | | | | | | | | |
| | | • | - | - | , | | | | | | | | | | | | | | | |



Open - Information only

To Report title Onewhero-Tuakau Community Board Discretionary Fund Report to 11 April 2022

Purpose of the report Te Take moo te puurongo

The purpose of this report is to update the Onewhero-Tuakau Community Board on the Discretionary fund spend to date, commitments and balance as at 11 April 2022

2. Staff recommendations Tuutohu-aa-kaimahi

THAT the Discretionary Fund Report to 11 April 2022 be received.

3. Attachments Ngaa taapirihanga

Attachment 1 – Discretionary Fund report to 11 April 2022

| Date: | 26 April 2022 |
|----------------|-------------------------------------|
| Report Author: | Jen Schimanski |
| Authorised by: | Alison Diaz Chief Financial Officer |

| ONEWHE | RO TUAKAU COMMUNITY BOARD DISCRETIONARY FUND REPORT | 2021/22 (July 2 | 2021 - June | 2022) |
|--------------|--|------------------|-------------|------------------------|
| As at Date: | 11-Apr-2022 | | | |
| 2021/22 - | - | | GL | 1.215.1704 |
| 2021/22 Annu | ial Plan y forward proposed | | | 28,878.00 58,177.00 |
| 2020/21 Carr | Total Funding | | - | 87,055.00 |
| | · · · · · · · · · · · · · · · · · · · | | = | 01,000100 |
| Income | | | | |
| | | | | |
| Total Income | | | - | |
| Total Income | | | - | |
| Expenditure | | | | excl GST |
| 15-Apr-21 | Belgravia Health and Leisure Group for entry fees to the Centennial Pools Tuakau for 2020/21 swimming | OTCB2102/03 | | 6,630.44 |
| | season. | 0.7.000.100.40.4 | | |
| 30-Aug-21 | \$1,978.00 (incl GST) committed to the Lions Club of Tuakau towards the cost of Christmas Flag Decorations 2021 | OTCB2108/06 | | 1,978.00 |
| 30-Aug-21 | Waikato District Council to raise an invoice on behalf of Onewhero-Tuakau Community Board to charge | OTCB2108/05 | | (2,801.74) |
| | Belgravia the sum of \$3,222.00 (incl GST) being the total receipted money for entry fees into the Tuakau Swimming pool for the 2020/21 swimming season. | | | |
| 11-Oct-21 | \$980.00 (incl GST) paid to the Port Waikato Residents and Ratepayers Association towards the cost of the | OTCB2110/06 | 980.00 | |
| | Christmas Parade, Childrens' Beach Dig and Music in the Gardens Event. | | | |
| 29-Mar-22 | less Funds returned - BS Returned OTBC2110/06 290322 | OTCB2110/06 | (467.14) | 512.86 |
| 11-Oct-21 | \$900.00 (incl GST) paid to the Port Waikato Residents and Ratepayers Association towards the cost of The | OTCB2110/07 | | 900.00 |
| 11-Oct-21 | Port Report. \$1.393.73 (incl. CST) poid to the Clap Murray Hell Association towards the cost of the 135th Year | OTCB2110/05 | | 1,293.73 |
| 11-001-21 | \$1,293.73 (incl GST) paid to the Glen Murray Hall Association towards the cost of the 125th Year Commemorative Tea Towels. | O1CB2110/03 | | 1,273.73 |
| | | | | |
| Tatal Forest | t4 | | - | 0.513.30 |
| Total Expend | iture | | - | 8,513.29 |
| | | | | |
| Net Funding | (Excluding commitments) | | = | 78,541.71 |
| COMMITME | NTS: | | | |
| | 113. | | | excl GST |
| 04-Jun-19 | Tuakau Youth Centre building project | OTCB1906/04 | | 3,000.00 |
| 06-Mar-20 | Entrance fees at the Tuakau Swimming Pool for the remainder of the 2019/20 summer season | OTCB2003/03 | | 3,550.00 |
| 01-Dec-20 | \$5000.00 (excl GST) committed to Belgravia Ltd or other nominated parties for additional enhancements to | OTCB2011/10 | | 5,000.00 |
| 20 Aug 21 | the Tuakau Swimming Pool | OTCB2109/04 | | 104.35 |
| 30-Aug-21 | Flowers commemorting the passing of Mr Bob MacLeod, Raglan Community Board member (\$120.00 incl GST) | OTCB2108/04 | | 104.35 |
| 22-Nov-21 | Commitment for a donation for the amount of \$100.00 (excluding GST) commemorating the passing of Ms | OTCB2111/04 | | 100.00 |
| | Hillary Barry to Breast Cancer Foundation by Mr Reeve online | | | |
| 22-Nov-21 | Commitment to Belgravia Leisure Ltd for the amount of \$7,000.00 (excluding GST) to subsidise the pool entry | OTCB2111/04 | | 7,000.00 |
| 22.11.21 | at the Tuakau Centennial Swimming Pool for the 2021-22 season | OTCD2111/04 | | 1.720.12 |
| 22-Nov-21 | Commitment for the amount of \$2,000.00 (including GST) towards the cost of Christmas events in Tuakau | OTCB2111/04 | | 1,739.13 |
| 22-Nov-21 | Commitment for the amount of \$3,000.00 (including GST) towards the cost of pool chemicals for the | OTCB2111/04 | | 2,608.70 |
| | Onewhero, Naike, Pukekawa and Te Kohanga School pools. | | | |
| 04-Mar-22 | Commitment from Onewhero-Tuakau Community Board Discretionary Fund for the amount of \$400 towards | OTCB2203/04 | | 400.00 |
| | ANZAC Day catering/food | | | |
| Total Comm | itments | | - | 23,502.17 |
| | | | - | , |
| Net Funding | Remaining (Including commitments) | | = | 55,039.54 |



Open - Information only

To Onewhero-Tuakau Community Board
Report title Third Quarter Service Request Report to
March 31 2022

Purpose of the report Te Take moo te puurongo

The purpose of this report is to update the Onewhero-Tuakau Community Board on the third quarter service request reporting for the wards of Onewhero and Tuakau.

2. Staff recommendations Tuutohu-aa-kaimahi

THAT the Third Quarter Service Request Report to March 31 2022 be received.

3. Attachments Ngaa taapirihanga

Attachment 1 – Third Quarter Service Request report

| Date: | 11 April 2022 |
|----------------|---|
| Report Author: | Evonne Miller |
| Authorised by: | Sue O'Gorman General Manager Customer Support |

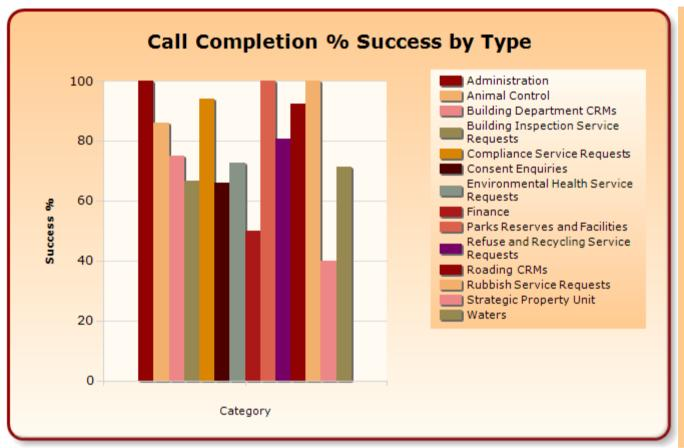
Service Request Time Frames By Ward for ONEWHERO

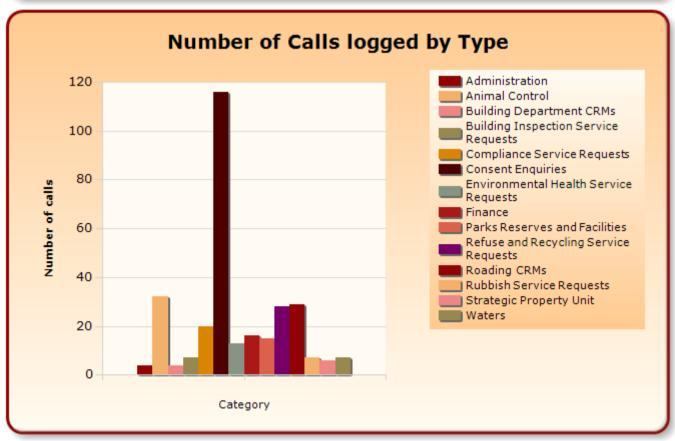
Date Range: 01/01/2022 to 31/03/2022

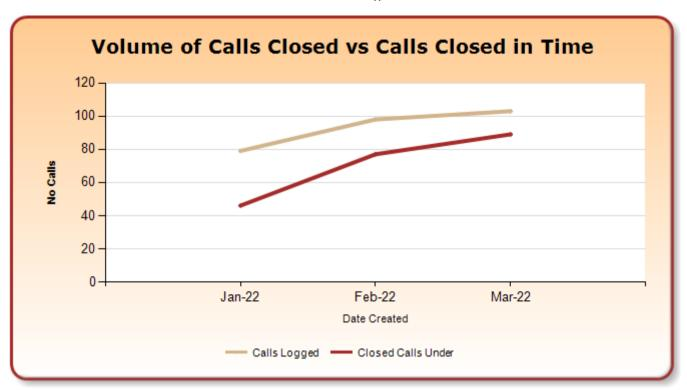


The success rate excludes Open Calls as outcome is not yet known.

4/11/2022 3:22:49 PM









| | | | Op | en | Clo | sed | |
|---|--|--------------------|-----------------------|------------------------|-------------------------|--------------------------|-----------------|
| Closed Calls are those calls logged during the time period that are now closed. | Open Calls are all the calls open for the ward and may have been logged at any time. | Number of Calls | Open Calls Over | Open Calls Under | Closed Calls Over | Closed Calls Under | Success Rate |
| Administration | | | | | | | |
| | Summary | 4 | | | | 4 | 100.00% |
| | Pro rated rates for the period xx to xx | 4 | | | | 4 | 100.00% |
| Animal Control | | | | | | | |
| | Summary | 32 | | 3 | 4 | 25 | 86.21% |
| | Animal Charges | 3 | | | 1 | 2 | 66.67% |
| | Dog Property Visit | 4 | | | 1 | 3 | 75.00% |
| | Dog Straying - Current | 9 | | | 1 | 8 | 88.89% |
| | Dog Straying - Historic | 2 | | | | 2 | 100.00% |
| | Dog Welfare - Not immediate threat to life | 1 | | | | 1 | 100.00% |
| | Dog/Animal Missing | 5 | | 3 | | 2 | 100.00% |
| | Dogs Aggression - Historic | 2 | | | | 2 | 100.00% |
| | Dogs Barking Nuisance | 4 | | | | 4 | 100.00% |
| | Livestock Trespassing - Current | 2 | | | 1 | 1 | 50.00% |
| Building Department CRMs | | | | | | | |
| Department Orins | Summary | 4 | | | 1 | 3 | 75.00% |
| | PRO General Enquiry | 4 | | | 1 | 3 | 75.00% |
| Building Inspection Service | | | | | | | |
| Requests | Summary | 7 | | 1 | 2 | 4 | 66.67% |
| | Building Inspection Service Requests | 7 | | 1 | 2 | 4 | 66.67% |
| Compliance Service Requests | | | | | | | |
| Service Requests | Summary | 20 | 3 | | 1 | 16 | 94.12% |
| | Compliance - Animal Bylaw | 1 | | | | 1 | 100.00% |
| | Compliance - Unauthorised Activity | 18 | 3 | | | 15 | 100.00% |
| | Illegal parking | 1 | | | 1 | | 0.00% |
| Consent Enquiries | | | | | | | |
| | Summary | 116 | | 4 | 38 | 74 | 66.07% |
| | Planning Process | 4 | | | 2 | 2 | 50.00% |
| | Property Information Request | 23 | | | 6 | 17 | 73.91% |
| | Rural Rapid Number assignment & purchase of plates | 6 | | 3 | 2 | 1 | 33.33% |
| | Zoning and District Plan Enquiries | 83 | | 1 | 28 | 54 | 65.85% |
| Environmental | | | | | | | |

| Health Service | Summary | 13 49 | 1 | 1 | 3 | 8 | 72.73% |
|----------------------------------|--|-------|---|---|---|----|---------|
| Requests | Environmental Health Complaint | 2 | | 1 | 1 | | 0.00% |
| | Noise Complaint - Environmental Health | 1 | | | | 1 | 100.00% |
| | Noise complaints straight to contractor | 10 | 1 | | 2 | 7 | 77.78% |
| Finance | | | | | | | |
| | Summary | 16 | | 2 | 7 | 7 | 50.00% |
| | Credit Control Query | 7 | | | 3 | 4 | 57.14% |
| | Rates query | 9 | | 2 | 4 | 3 | 42.86% |
| Parks Reserves and Facilities | | | | | | | |
| and Facilities | Summary | 15 | | 1 | | 14 | 100.00% |
| | Parks & Reserves - Reserve Issues | 15 | | 1 | | 14 | 100.00% |
| Refuse and Recycling Service | Summary | 28 | | 2 | 5 | 21 | 80.77% |
| Requests | New collections | 1 | | | 1 | | 0.00% |
| | Recycling Not Collected | 11 | | | 2 | 9 | 81.82% |
| | Refuse - Non-Collection | 7 | | 2 | | 5 | 100.00% |
| | Refuse & Recycling Contractor Complaints | 1 | | | | 1 | 100.00% |
| | Refuse & Recycling Enquiries | 5 | | | 2 | 3 | 60.00% |
| | Tuakau Wheelie Bins | 3 | | | | 3 | 100.00% |
| Roading CRMs | | | | | | | |
| | Summary | 29 | | 2 | 2 | 25 | 92.59% |
| | Emergency Events - 1 Hr Response | 1 | | | | 1 | 100.00% |
| | New Vehicle Entrance Request | 2 | | | | 2 | 100.00% |
| | Road Culvert Maintenance | 3 | | | | 3 | 100.00% |
| | Road Safety Issue Enquiries | 3 | | | | 3 | 100.00% |
| | Roading Work Assessment Required - OnSite 5WD | 8 | | 1 | 1 | 6 | 85.71% |
| | Routine Roading Work Direct to Contractor 5WD Comp | 4 | | 1 | | 3 | 100.00% |
| | Urgent Roading Work 4Hr Response | 6 | | | | 6 | 100.00% |
| | Vegetation Maintenance | 2 | | | 1 | 1 | 50.00% |
| Rubbish Service Requests | | | | | | | |
| requests | Summary | 7 | 2 | 1 | | 4 | 100.00% |
| | Abandoned Vehicle | 1 | | 1 | | | 0.00% |
| | Illegal Rubbish Dumping | 6 | 2 | | | 4 | 100.00% |
| Strategic Property Unit | | | | | | | |
| Unit | Summary | 6 | 1 | | 3 | 2 | 40.00% |
| | Council owned land CRMs | 1 | | | | 1 | 100.00% |
| | Lease and Licence Enquiry (Existing Lease/Licence) | 1 | 1 | | | | 0.00% |

| | Paper Roads Enquiries CRM | 4 50 | | | 3 | 1 | 25.00% |
|--------|---|------|---|----|----|-----|---------|
| Waters | | | | | | | |
| | Summary | 7 | | | 2 | 5 | 71.43% |
| | 3 Waters Enquiry | 1 | | | 1 | | 0.00% |
| | Drinking water billing | 1 | | | | 1 | 100.00% |
| | Drinking Water Quantity/Pressure | 1 | | | | 1 | 100.00% |
| | No Drinking Water | 2 | | | 1 | 1 | 50.00% |
| | Stormwater Open Drains | 1 | | | | 1 | 100.00% |
| | Waters - Waste water new connection request | 1 | | | | 1 | 100.00% |
| Total | | 304 | 7 | 17 | 68 | 212 | 75.71% |

Service Request Time Frames By Ward for

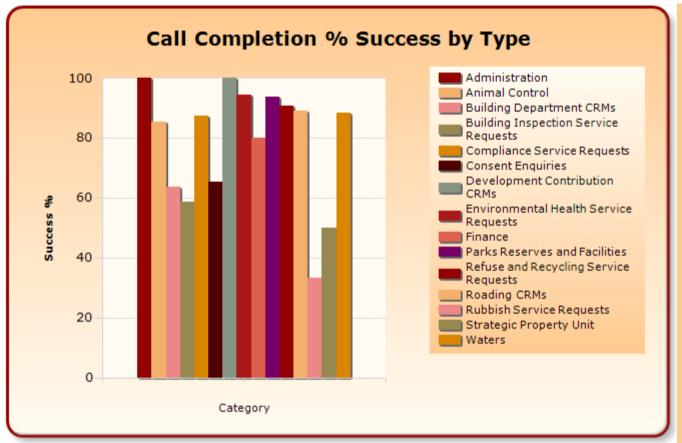
TUAKAU


Date Range: 01/01/2022 to 31/03/2022

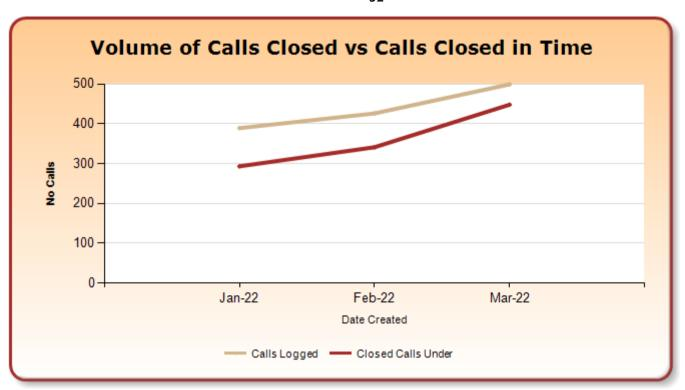


The success rate excludes Open Calls as outcome is not yet known.

4/11/2022 3:24:28 PM









| | | | Op | en | Clo | sed | |
|---|--|--------------------|-----------------------|------------------------|-------------------------|--------------------------|-----------------|
| Closed Calls are those calls logged during the time period that are now closed. | Open Calls are all the calls open for the ward and may have been logged at any time. | Number of Calls | Open Calls Over | Open Calls Under | Closed Calls Over | Closed Calls Under | Success Rate |
| Administration | | | | | | | |
| | Summary | 50 | 1 | | | 49 | 100.00% |
| | Pro rated rates for the period xx to xx | 50 | 1 | | | 49 | 100.00% |
| Animal Control | | | | | | | |
| | Summary | 126 | 1 | 16 | 16 | 93 | 85.32% |
| | Animal Charges | 6 | | | | 6 | 100.00% |
| | Dog / Cat Trap Required | 2 | | 2 | | | 0.00% |
| | Dog Property Visit | 7 | 1 | 1 | 1 | 4 | 80.00% |
| | Dog Straying - Current | 29 | | | 12 | 17 | 58.62% |
| | Dog Straying - Historic | 17 | | 1 | | 16 | 100.00% |
| | Dog Surrender | 2 | | | | 2 | 100.00% |
| | Dog Welfare - Immediate threat to life | 2 | | | | 2 | 100.00% |
| | Dog Welfare - Not immediate threat to life | 5 | | | | 5 | 100.00% |
| | Dog/Animal Missing | 9 | | 6 | | 3 | 100.00% |
| | Dogs Aggression - Current | 6 | | | 2 | 4 | 66.67% |
| | Dogs Aggression - Historic | 9 | | | 1 | 8 | 88.89% |
| | Dogs Barking Nuisance | 23 | | 6 | | 17 | 100.00% |
| | Livestock Trespassing - Current | 8 | | | | 8 | 100.00% |
| | Livestock Trespassing - Historic | 1 | | | | 1 | 100.00% |
| Building | | | | | | | |
| Department CRMs | Summary | 11 | | | 4 | 7 | 63.64% |
| | Building near any Pipe/Infrastructure may req CCTV | 1 | | | | 1 | 100.00% |
| | PRO General Enquiry | 10 | | | 4 | 6 | 60.00% |
| Building | | | | | | | |
| Inspection Service Requests | Summary | 17 | | | 7 | 10 | 58.82% |
| rioquosio | Building Inspection Service Requests | 17 | | | 7 | 10 | 58.82% |
| Compliance | | | | | | | |
| Service Requests | Summary | 54 | 16 | 6 | 4 | 28 | 87.50% |
| | Compliance - Animal Bylaw | 2 | 1 | 1 | | | 0.00% |
| | Compliance - Unauthorised Activity | 39 | 12 | 4 | | 23 | 100.00% |
| | Freedom Camping incidents/complaints/queries | 2 | | | | 2 | 100.00% |

| | Illegal parking | 9 54 | 2 | 1 | 3 | 3 | 50.00% |
|----------------------------|--|-------------|---|----------|-----|-----|---------|
| | Non-animal bylaws | 2 | 1 | 1 | 1 | 3 | 0.00% |
| Consent Enquiries | <u> </u> | 2 | ' | | ' | | 0.00 /6 |
| Consent Enquires | Summary | 298 | | 9 | 100 | 189 | 65.40% |
| | Planning Process | 6 | | <u> </u> | 5 | 1 | 16.67% |
| | Property Information Request | 84 | | 8 | 12 | 64 | 84.21% |
| | Rural Rapid Number assignment & purchase of plates | 2 | | | | 2 | 100.00% |
| | Zoning and District Plan Enquiries | 206 | | 1 | 83 | 122 | 59.51% |
| Development | | | | | | | |
| Contribution CRMs | Summary | 1 | | | | 1 | 100.00% |
| | Development Contribution Enquiries | 1 | | | | 1 | 100.00% |
| Environmental | | | | | | | |
| Health Service Requests | Summary | 115 | 7 | 2 | 6 | 100 | 94.34% |
| | Environmental Health Complaint | 12 | 2 | 1 | 6 | 3 | 33.33% |
| | Noise Complaint - | 5 | | 1 | | 4 | 100.00% |
| | Environmental Health Noise complaints straight to | 98 | 5 | | | 93 | 100.00% |
| Finance | contractor | | | | | | |
| rmance | Cummony | 77 | | 4 | 45 | 0.4 | 00.000/ |
| | Summary Cradit Control Quart | 77 | | 1 | 15 | 61 | 80.26% |
| | Credit Control Query | 50 | | 1 | 9 | 40 | 81.63% |
| Parks Reserves | Rates query | 27 | | | 6 | 21 | 77.78% |
| and Facilities | Summary | 70 | | E | 4 | 61 | 02.050/ |
| | Summary Parks & Reserves - Boat | 70 | | 5 | 4 | 01 | 93.85% |
| | Ramp and Jetty issues | 1 | | | | 1 | 100.00% |
| | Parks & Reserves - Buildings | 13 | | 1 | | 12 | 100.00% |
| | Parks & Reserves - Graffiti | 4 | | | | 4 | 100.00% |
| | Parks & Reserves - Park Furniture | 1 | | | | 1 | 100.00% |
| | Parks & Reserves - Reserve Issues | 42 | | 4 | | 38 | 100.00% |
| | Parks & Reserves - Urgent Public Toilet Issues | 4 | | | 4 | | 0.00% |
| | Parks & Reserves-Council owned buildings on reserv | 5 | | | | 5 | 100.00% |
| Refuse and | | | | | | | |
| Recycling Service Requests | Summary | 230 | 7 | 29 | 18 | 176 | 90.72% |
| | New collections | 4 | | | | 4 | 100.00% |
| | Recycling Not Collected | 65 | 5 | 5 | 2 | 53 | 96.36% |
| | Refuse - Non-Collection | 83 | 2 | 13 | 5 | 63 | 92.65% |
| | Refuse & Recycling Contractor Complaints | 11 | | 4 | 2 | 5 | 71.43% |
| | Refuse & Recycling | 21 | | 1 | 5 | 15 | 75.00% |

| | Enquiries | 55 | | | | | |
|-----------------------------|--|----------|----|----|---------|-----|---------|
| | Rubbish bag sticker/tag | 8 | | 1 | 4 | 3 | 42.86% |
| | orders - internal use only Tuakau Wheelie Bins | 38 | | 5 | | 33 | 100.00% |
| Roading CRMs | | | | | | | |
| | Summary | 97 | 1 | 14 | 9 | 73 | 89.02% |
| | Boundary fences on roads - permanent & temporary | 1 | | | | 1 | 100.00% |
| | Footpath Maintenance - Non_Urgent | 2 | | 1 | | 1 | 100.00% |
| | New Vehicle Entrance Request | 25 | | 7 | | 18 | 100.00% |
| | Request 4 new street light path sign etc | 3 | | 3 | | | 0.00% |
| | Road Culvert Maintenance | 8 | | | 2 | 6 | 75.00% |
| | Road Marking Sign & Barrier Maint Marker Posts | 4 | | 1 | | 3 | 100.00% |
| | Road Safety Issue Enquiries | 4 | | | 2 | 2 | 50.00% |
| | Roading Work Assessment Required - OnSite 5WD | 15 | | 1 | 1 | 13 | 92.86% |
| | Routine Roading Work Direct to Contractor 5WD Comp | 7 | 1 | | | 6 | 100.00% |
| | Street Light Maintenance | 16 | | 1 | 3 | 12 | 80.00% |
| | Urgent Roading Work 4Hr Response | 8 | | | | 8 | 100.00% |
| | Vegetation Maintenance | 4 | | | 1 | 3 | 75.00% |
| Rubbish Service Requests | | | | | | | |
| | Summary About danced Makiela | 26 | | 2 | 16 | 8 | 33.33% |
| | Abandoned Vehicle Illegal Rubbish Dumping | 5 21 | | 2 | 5 11 | 0 | 0.00% |
| Strategic Property | illegal Kubbish Dumping | <u> </u> | | 2 | 11 | 8 | 42.11% |
| Unit | Summary | 8 | | | 4 | 4 | 50.00% |
| | Council owned land CRMs | 1 | | | 1 | | 0.00% |
| | Paper Roads Enquiries CRM | 6 | | | 3 | 3 | 50.00% |
| | Pensioner Housing Issue Request | 1 | | | | 1 | 100.00% |
| Waters | | | | | | | |
| | Summary | 286 | 18 | 17 | 29 | 222 | 88.45% |
| | 3 Waters Enquiry | 7 | 1 | | 1 | 5 | 83.33% |
| | 3 Waters Safety Complaint - Non Urgent | 1 | | | | 1 | 100.00% |
| | Drinking water billing | 13 | | | | 13 | 100.00% |
| | Drinking Water Final Meter Read | 84 | | 15 | 1 | 68 | 98.55% |
| | Drinking Water Major Leak | 27 | | | 8 | 19 | 70.37% |
| | Drinking Water minor leak | 49 | 1 | | | 48 | 100.00% |
| | Drinking Water quality | 4 | | | | 4 | 100.00% |
| | Drinking Water Quantity/Pressure | 7 | | | | 7 | 100.00% |

| | | 56 | | | | | |
|-------|--|------|----|-----|-----|------|---------|
| | Fix Water Toby | 32 | 15 | 1 | | 16 | 100.00% |
| | No Drinking Water | 5 | | | 1 | 4 | 80.00% |
| | Stormwater Blocked pipe | 2 | | | | 2 | 100.00% |
| | Stormwater Property Flooding | 3 | | | | 3 | 100.00% |
| | Wastewater Overflow or Blocked Pipe | 16 | 1 | | 3 | 12 | 80.00% |
| | Wastewater Pump Alarm | 27 | | 1 | 15 | 11 | 42.31% |
| | Waters - Drinking water new connection request | 8 | | | | 8 | 100.00% |
| | Waters - Waste water new connection request | 1 | | | | 1 | 100.00% |
| Total | | 1466 | 51 | 101 | 232 | 1082 | 82.34% |