

Agenda for a meeting of the Taupiri Community Board to be held in the War Memorial Hall, Greenlane Road, Taupiri on **MONDAY 30 NOVEMBER 2020** commencing at **6.00pm**.

Information and recommendations are included in the reports to assist the Board in the decision-making process and may not constitute Council's decision or policy until considered by the Board.

I. APOLOGIES AND LEAVE OF ABSENCE

2. CONFIRMATION OF STATUS OF AGENDA

3. <u>DISCLOSURES OF INTEREST</u>

4. **CONFIRMATION OF MINUTES**

Meeting held on Monday 19 October 2020

3

5. PUBLIC FORUM

6. REPORTS

6. l	Transportation – Rail Link	Verbal
6.2	Freedom Camping Bylaw Review	10
6.3	Year to Date Service Request Report to 30 September 2020	47
6.4	Mural Paintings in and around Taupiri	Verbal
6.5	Community Plan Booklet	Verbal
6.6	Discretionary Fund Report to 12 November 2020	52
6.7	Works & Issues Report - November 2020	54
6.8	Schedule of Meetings 2021	62
6.9	Chairperson's Report	Verbal
6.10	Councillors' Report	Verbal

7. PROJECTS

/.I	Parks & Reserves – Mr Van Dam/Ms Morley	Verbal
7.2	Taupiri School updates – Mr Lovell/Ms Ormsby-Cocup	Verbal
7.3	Taupiri Mountain (Maunga) – Ms Ormsby Cocup/ Ms Morley/ Ms Henry	Verbal
7.4	Emergency Procedures – Civil Defence – Ms Morley	Verbal
7.5	Road Frontages/Gardens/Mowing – All members	Verbal
7.6	Footpaths/Road signs/Lighting/Tunnels – All members	Verbal
7.7	Roads - Potholes/Intersections/Bridges - All members	Verba
7.8	Halls- All members	Verba

GJ lon CHIEF EXECUTIVE



Open Meeting

To Taupiri Community Board

From Gavin Ion

Chief Executive

Date 4 November 2020

Prepared by Grace Brady

Democracy Advisor

Chief Executive Approved Y

Reference # GOV0506

Report Title | Confirmation of Minutes

I. EXECUTIVE SUMMARY

To confirm the minutes of a meeting of the Taupiri Community Board held on Monday 19 October 2020.

2. RECOMMENDATION

THAT the minutes of a meeting of the Taupiri Community Board held on Monday 19 October 2020 be confirmed as a true and correct record of that meeting.

3. ATTACHMENTS

TCB Minutes - Monday, 19 October 2020



MINUTES of a meeting of the Taupiri Community Board held in the Memorial Hall, Greenlane Road, Taupiri on **MONDAY 19 OCTOBER 2020** commencing at **6.01pm**.

Present:

Ms D Lovell (Chairperson)
Mr R Van Dam (Deputy Chairperson) [6.04pm]
Cr JM Gibb
Cr EM Patterson
Mr H Lovell
Ms J Morley
Ms | Henry

Attending:

Ms L Van Den Bemd (Community Development Advisor)
Ms G Brady (Democracy Advisor)
Members of the public

APOLOGIES AND LEAVE OF ABSENCE

Resolved: (Cr Gibb/Mr H Lovell)

THAT an apology for lateness be received from Mr R Van Dam;

AND THAT an apology be received from Miss S Ormsby-Cocup.

CARRIED TCB2010/01

CONFIRMATION OF STATUS OF AGENDA ITEMS

Resolved: (Mr H Lovell/Ms J Henry)

THAT the agenda for a meeting of the Taupiri Community Board held on 19 October 2020 be confirmed and all items therein be considered in open meeting;

AND THAT all reports be received.

CARRIED TCB2010/02

ı

DISCLOSURES OF INTEREST

There were no disclosures of interest.

CONFIRMATION OF MINUTES

Resolved: (Ms J Morley/Ms J Henry)

THAT the minutes of a meeting of the Taupiri Community Board held on Monday 7 September 2020 be confirmed as a true and correct record of that meeting.

CARRIED TCB2010/03

PUBLIC FORUM

Public Forum
Agenda Item 5.1

Mr Craig Graham and Mr Fraser Graham spoke in support of Agenda Item 6.3 (*Proposal for Walkway and Cycle Track in Taupiri*)

REPORTS

<u>Discretionary Fund Report to 30 September 2020</u> Agenda Item 6.1

The report was received [TCB2010/2 refers] and the following items were discussed.

ANZAC crosses – MENZSHED Huntly had provided the Board with a quote of \$300 for 50 crosses, including GST. The quote included construction and painting but not stencilled names. The wood would remain untreated but could be stored indoors.

ACTION: Amendment to be made in the report. Reference to "14 Aug 17" for the committed funding allocated to Chair to purchase miscellaneous items (TCB1708/03) to be changed to "19 Oct 2020".

ACTION: Staff to transfer the balance of \$700 from the ANZAC cross commitment to the Board's funding pool.

Mr R Van Dam joined the meeting at 6.04pm during the discussion on the above item.

Resolved: (Crs Gibb/Patterson)

THAT the Taupiri Community Board approves payment to MENZSHED Huntly in the amount of \$300 (including GST) for the construction of 50 ANZAC crosses

CARRIED TCB2010/04

Taupiri Works and Issues Report Agenda Item 6.2

The report was received [TCB2010/2 refers] and the following items were discussed.

ACTION: The following items to be removed from the register:

- Orini Footbridge
- Wright Street
- ANZAC crosses
 - TPI Community Project Funding
 - The Board agreed to hold a workshop in Taupiri Memorial Hall on 9 November at 6pm to discuss.
 - Cr Patterson gave an update on the earthquake assessment and confirmed that Memorial Hall had been penalised based on the building's brick veneer and brick chimney. Noted that no physical assessment had been done of the building. Next stage would be a site inspection for a more definitive assessment.

ACTION: Chair to email documents relating to the Community Plan to board members in advance of the workshop.

ACTION: Staff to provide a projector for the Community Plan Workshop on 9 November.

ACTION: Staff to present pricing and planning details to the Board of three artists who could paint the green boxes at 9 November workshop. A further option to reach out to schools and the community to paint the green boxes would also be discussed.

- Taupiri School Updates Staff were confident that proposed works on traffic calming measures would be complete by the end of 2020
- Gordonton Bridge Footpath Staff had advised that this was under NZTA authority.

ACTION: Staff to provide an update by email to the Board members on all logged reports from the previous six months.

 Hall Committee – A spring clean was required. The Board agreed a commercial cleaner could provide this service but noted that it was the Hall Committee's responsibility to organise and fund this.

ACTION: Staff to contact Deirdre McDonald to ask that an email be sent out to all Hall Committees suggesting a spring clean of halls.

- Taupiri Expressway 100km speed sign Cr Patterson confirmed that NZTA will not be changing the 100km sign and that it would remain until the revocation process was completed. The 80km sign was temporary while construction was underway.
- Maaori cultural centre in Taupiri Board members had met with the Taupiri Marae Chair. Further discussion with the Marae was required in 2021. Possibility of story telling boards along the walkway rather than a cultural centre. Waikato Tainui suggested that the campground at Hopuhopu could be a suitable location.

• Daffodil bulb volunteer planting day – Suggested planting in April 2021. to advise of suitable planting locations.

ACTION: Ms Morley to contact Kim Wood (staff) about suitable daffodil planting locations and to request contact details for City Care in relating to harvesting of plantings that may be repurposed in the community.

<u>Proposal for Walkway and Cycle Track in Taupiri</u> Agenda Item 6.3

The report was received [TCB2010/2 refers] and the following items were discussed.

- Community engagement was essential before funding was sought.
- Next step was to discuss with further with staff.
- Members of the public, Mr Craig Graham and Mr Frasier Graham who are local landowners spoke in support of the walkway.

ACTION: Cr Patterson and Chair to engage with Mr Craig Graham and Mr Fraser Graham on potential pathways on their land for the Walkway and Cycle Track.

Resolved: (Cr Gibb/Ms J Henry)

THAT the report be received;

AND THAT the Taupiri Community Board approves the draft proposal of the establishment of a walkway and cycle track in Taupiri.

AND FURTHER THAT the Taupiri Community Board agrees to engage with the community and Council staff (Community Connections) before applying for funding.

CARRIED TCB2010/05

Chairperson's Report

Agenda Item 6.5

The Chair gave a verbal report and answered questions of the Board.

- Pruning and trimming day Positive feedback on the Board's event had been received.
- Murphy Lane gates Workmanship was not up to standard. Staff had suggested a staggered gate be erected.

ACTION: Cr Gibb to follow up with staff on Murphy Lane gate installation.

Councillors' Report

Agenda Item 6.6

Crs Gibb and Patterson gave a verbal overview on current Council issues.

- A new weight limit for rubbish bags had been set at 15kg.
- District plan, workshops and policy review updates were provided.

PROJECTS

Parks & Reserves

Agenda Item 7.1

Mr Van Dam and Ms Morley gave a verbal update.

Taupiri School Updates

Agenda Item 7.2

No discussion.

Taupiri Mountain (Maunga)

Agenda Item 7.3

Ms Henry stated discussion was still ongoing.

<u>Emergency Procedures – Civil Defence</u>

Agenda Item 7.4

No discussion.

Road Frontages/Gardens/Mowing

Agenda Item 7.5

No discussion.

Foot	paths/R	oad si	gns/L	ighting	/Tunnels
Agen	Ida Iten	1 7.6		•	

No discussion.

 $\underline{Roads-Pot\ hoes/Intersections/Bridges}$

Agenda Item 7.7

No discussion.

Halls

Agenda Item 7.6

No discussion.

There being no further business the meeting was declared closed at 7.21pm.

Minutes approved and confirmed this

day of

2020.

D Lovell

CHAIRPERSON



Open Meeting

To Ngaruawahia Community Board

From Dorothy Lovell

Taupiri Community Board Chair

Date | 4 November 2020

Prepared by Grace Brady

Democracy Advisor

Chief Executive Approved Y

DWS Document Set # GOV0507

Report Title | Freedom Camping Bylaw Review

I. EXECUTIVE SUMMARY

The Freedom Camping Bylaw Review report is attached for the Board's information.

2. RECOMMENDATION

THAT the report from the Chairperson be received.

3. ATTACHMENTS

Freedom Camping Bylaw Review information update



Waikato District Council

Freedom Camping Bylaw 2016

Waikato District Council, in exercise of its powers under the Local Government Act 2002 and the Freedom Camping Act 2011 and their respective amendments, and all other relevant powers, hereby makes the following bylaw.

Introduction

1.0 Purpose

- 1.1 To protect our unique environment and our residents from issues associated with freedom camping.
- 1.2 To provide information on areas within the District that are appropriate for freedom camping.

2.0 Short title, commencement and application

- 2.1 The bylaw shall be known as the 'Waikato District Council Freedom Camping Bylaw 2016'.
- 2.2 The bylaw shall apply to the Waikato District.
- 2.3 The bylaw shall come into force on 17 October 2016.
- 2.4 Other legislation and regulatory tools that are relevant to freedom camping include the Reserves Act 1977, the Waikato District Plan and other Council bylaws. Whilst the Council endeavours to ensure consistency in its approach to freedom camping, reserves in the Waikato District are managed through reserve management plans. The Waikato District Council General Reserve Management Plan prohibits camping on all reserves unless it is specifically provided for in any other operative reserve management plan. Only the reserve management plans for Onewhero and Te Kauwhata domains allow for freedom camping and these are identified in this bylaw.

3.1 Definitions

For the purposes of this Bylaw, the following definitions shall apply, unless inconsistent with the context:

Act means the Freedom Camping Act 2011.

Camping ground (a) a camping ground that has a current certificate of registration

under the Camping-Grounds Regulations 1985; and

(b) any site at which a fee is payable for camping at the site.

Council means the Waikato District Council

District

means the Waikato District.

Freedom camp

means to camp (other than at a camping ground) within 200m of a motor vehicle accessible area using I or more of the following:

- (a) a tent or other temporary structure:
- (b) a caravan:
- (c) a car, campervan, housetruck, or other motor vehicle.

In this Bylaw, freedom camping does not include the following activities:

- (a) temporary and short-term parking of a motor vehicle:
- (b) recreational activities commonly known as day-trip excursions:
- (c) resting or sleeping at the roadside in a caravan or motor vehicle to avoid driver fatigue.

Local authority area

- (a) means an area of land—
 - (i) that is within the district of a local authority; and
 - (ii) that is controlled or managed by the local authority.

Self-contained vehicle

means a vehicle designed and built for the purpose of camping which has the capability of meeting the ablutionary and sanitary needs of occupants of that vehicle for a minimum of three days without requiring any external services or discharging any waste and complies with New Zealand Standard 5465:2001, as evidenced by the display of a current self-containment warrant issued under New Zealand Standard Self Containment of Motor Caravans and Caravans, NZS 5465:2001, and any subsequent amendments. For the avoidance of doubt, a self-contained vehicle must be equipped with a toilet that is secured when travelling. The toilet must be readily usable within the vehicle.

Non self-contained vehicle

A vehicle that is being used for the purpose of camping is not displaying a current self-containment warrant.

4.0 Controls for Freedom Camping

- 4.1 Freedom camping is permitted in any local authority area within the District unless it is prohibited or restricted in an area:
 - a) in accordance with this Bylaw; or
 - b) under any other enactment.

5.0 Prohibited areas

5.1 A person must not freedom camp in any prohibited area within the District, as identified in Schedule One: Prohibited Areas for Freedom Camping, without the prior written consent of the Council.

6.0 Restricted areas

- 6.1 A person may freedom camp in a self-contained vehicle throughout the District for a maximum of 3 nights in any one month, in any one area, except in the areas identified in Schedule 1. Self-contained vehicles are subject to additional controls for those areas listed in Schedule Two "Restricted Areas for Freedom Camping" Table A.
- 6.2 If a person is not in a self-contained vehicle freedom camping can only occur for a maximum of 2 nights in any one month, in any area identified in Schedule Two: "Restricted Areas for Freedom Camping" Table B, subject to the specific restrictions listed for that area.

7.0 Prior consent from Council

- 7.1 A person may seek permission from the Council to allow freedom camping outside the parameters of Schedule One and Schedule Two. This may be granted at the Councils discretion. The Council may attach conditions to any consent that is granted.
- 7.2 Consent must be applied for in writing to the Chief Executive of the Council at least 30 days in prior to the date on which freedom camping is planned in the prohibited or restricted area.

8.0 Temporary closure of an area to freedom camping

- 8.1 The Chief Executive of the Council may temporarily close or restrict freedom camping in any area or part of any area where the closure or restriction is considered necessary to:
 - a) prevent damage to the local authority area or facilities in the area; or
 - b) allow maintenance to the local authority area or facilities; or
 - c) protect the safety of persons or property; or
 - d) provide for better public access, including in circumstances where events are planned for that area.

9.0 Offences

9.1 Every person commits an offence against this bylaw who freedom camps in a local authority area in breach of any prohibition or restriction in this Bylaw.

10.0 General

10.1 Any notice, order or other document which is required by this bylaw to be served or given or sent to any person shall be deemed to have been duly served given or sent if delivered to such person or left at his or her residence or workplace or posted to such person at his or her last known address.

This bylaw was made pursuant to a resolution passed by the Waikato District Council on 12 September 2016.
THE COMMON SEAL of WAIKATO DISTRICT COUNCIL was hereto affixed in the presence of:
Mayor
Chief Executive

Schedule One: Prohibited areas for freedom camping

- A. Freedom Camping is prohibited on all local authority cemetery areas and their associated carparks.
- B. Freedom Camping is prohibited on the local authority areas identified below:

Raglan	
Area Name / Description	Map Reference No.
Manu Bay reserve and surrounding area	WDC_2016_01
696 Wainui Road, Raglan and that section of Wainui Road adjacent to the Manu Bay reserve.	
Tohora Close, Calvert Road, Whale Bay	WDC_2016_02
Ngarunui Beach Reserve, Wainui Reserve	WDC_2016_03
330 Wainui Road, Raglan	
Kopua Domain	WDC_2016_04
61 Marine Parade, Raglan	
Cliff Street, Puriri Street	WDC_2016_05
From 2 Cliff Street to 1 Puriri Street, Raglan	
Riria Kereopa Drive, Wainamu Road	WDC_2016_06
Wainui Road	WDC_2016_07
Papanui Point Carpark	WDC_2016_08
Swann Access Road, Ruapkue Beach	WDC_2016_09
Ruapuke Beach Road	WDC_2016_10
Bridal Falls Car park	WDC_2016_11
Kawhia Road, Te Mata Greenslade Road	WDC_2016_26
Earles Place	WDC_2016_27
Raglan CBD	WDC_2016_28
Raglan Wharf	WDC_2016_29
Lorenzen Bay Road, Sunshine Rise	WDC_2016_30

Ngaruawahia	
Area Name / Description	Map Reference No.
Waikato Esplanade	WDC_2016_12
I-52 Waikato Esplanade.	
Patterson Park	WDC_2016_13
Horotiu Bridge carpark area	WDC_2016_14
Wainago Road	WDC_2016_15
Section at end of Hakarimata track	
Brownlee Ave	WDC_2016_16
Hakarimata Track Car park area	
Hopuhopu	WDC_2016_17
451-477 Old Taupiri Road HOPUHOPU	

Port Waikato	
Area Name / Description	Map Reference No.
Maraetai Bay Reserve Maunsell Road.	WDC_2016_18
Sunset Beach carpark Maunsell Rd	WDC_2016_25

Schedule Two: Restricted areas for freedom camping

Table A: Areas where freedom camping for self-contained vehicles have specific restrictions:

Area Name / Description	Restriction	Map Reference No.
The Point, Ngaruawahia		WDC_2016_19
Lower Waikato Esplanade	Location is restricted to a designated area.	
	The designated area cannot be used if it is required for events.	
St. Stephens car park, Tuakau		WDC_2016_20
8 St Stephens Avenue.	Sign posted part of car park only.	
	Permitted camping hours between 6pm at night and 10am the next morning.	
	Maximum stay of two nights	

Table B: Non self-contained vehicles may only freedom camp for a maximum of two nights in the areas that are specified in the table below:

Area Name / Description	Restriction	Map Reference No.
Onewhero Domain 14 Hall Road	Location is restricted to a designated area. The designated area cannot be used if it is required for events.	WDC_2016_21
<u>Te Kauwhata Domain</u> Mahi Road	Location is restricted to a designated area. The designated area cannot be used if it is required for events.	WDC_2016_22





Description: Manu Bay Reserve

Map Reference: Wdc_2016_01

Legend

Parcel

FreeCamp

Prohibited



COPYRIGHT @ WAIKATO DISTRICT COUNCIL
Road Hormation derive J from RAMM
cadastre boon-caies sosced from
Land Information New Zealand under CC-By
Innegery SOL-coed from NZAerial M/J Png
andbr W kato Resjona Counci





Description: Tohora Close, Calvert Road, Whale Bay

Map Reference: Wdc_2016_02

Legend

Parcel

FreeCamp

Prohibited



COPYRIGHT® WAIKATO DISTRICT COUNCIL Road Incrmation derive J from RAMM cadastre boon-aies sosced from Land Information New Zealand under CC-By Imagery SOL-ced from NZAerial MJPng and br W kato Resjona Counci





Description: Ngarunui Beach Reserve

Map Reference: Wdc_2016_03

Legend

Parcel

FreeCamp

Prohibited



COPYRIGHT® WAIKATO DISTRICT COUNCIL Road Information deriveJ from RAMM cadastre boon<aises sosced from Land Information New Zealand under CC-By Innegery SOLCOE andbr W kato Resjona Counci





Description: Kopua Domain

Map Reference: Wdc_2016_04

Legend

Parcel

FreeCamp

Prohibited



COPYRIGHT® WAIKATO DISTRICT COUNCIL Road Incrmation deriveJ from RAMM cadastre boon<aises sosced from Land Information New Zealand under CC-By Innegery SOLCC-By Innegery SOLCouncil Wato Resjona Counci





Description: Cliff Street, Puriri Street

Map Reference: Wdc_2016_05

Legend

Parcel

FreeCamp

Prohibited



COPYRIGHT@ WAIKATO DISTRICT COUNCIL Road Information deriveJ from RAMM cadastre boon-caies sosced from Land Information New Zealand under CC-By Imagery SOL-ced from NZ Aerial M*JPng andbr W kato Resjona Counci





Description: Riria Kereopa Drive, Wainamu Road

Map Reference: Wdc_2016_06

Legend

Parcel

FreeCamp

Prohibited



COPYRIGHT® WAIKATO DISTRICT COUNCIL Road Information deriveJ from RAMM cadastre boon-caies sosced from Land Information New Zealand under CC-By magery SOL-ced from NZAerial M*J*Png andb*r W kato Resjona Counci





Description: Wainui Road

Map Reference: Wdc_2016_07

Legend

Parcel

FreeCamp

Prohibited



COPYRIGHT@ WAIKATO DISTRICT COUNCIL
Road Information derive J from RAMM
cadastre boon-aies sosced from
Land Informetion New Zealand under CC-By
Innegery SOL-coed from NZAerial M J Png
andtr W kato Resjona Counci





Description: Wainui Road

Map Reference: Wdc_2016_07

Legend


Parcel

FreeCamp

Prohibited



COPYRIGHT® WAIKATO DISTRICT COUNCIL Road Information deriveJ from RAMM cadastre boon<aises sosced from Land Information New Zealand under CC-By Innegery SOLCOEMT and W Wato Resjona Counci





Description: Papanui Point Carpark

Map Reference: Wdc_2016_08

Legend

Parcel

FreeCamp

Prohibited



COPYRIGHT® WAIKATO DISTRICT COUNCIL
Road Incrmation deriveJ from RAMM
cadastre boon-aies sosced from
Land Informetion New Zealand under CC-By
hnegery SOL<cedfrom NZAerial MJ Png
andtr W kato Resjona Counci





Description: Swann Access Road, Ruapkue Beach

Map Reference: Wdc_2016_09

Legend

Parcel

FreeCamp

Prohibited



COPYRIGHT® WAIKATO DISTRICT COUNCIL Road Information deriveJ from RAMM cadastre boon-aies sosced from Land Information New Zealand under CC-By magery SOL</br>
Robert W kato Resjona Counci





Description: Ruapuke Beach Road

Map Reference: Wdc_2016_10

Legend

Parcel

FreeCamp

Prohibited



COPYRIGHT® WAIKATO DISTRICT COUNCIL Road Information deriveJ from RAMM cadastre boon<aises sosced from Land Information New Zealand under CC-By Innegery SOLcedfrom NZAerial MJPng andbr W kato Resjona Counci





Description: Bridal Falls

Map Reference: Wdc_2016_11

Legend

Parcel

FreeCamp

Prohibited



COPYRIGHT® WAIKATO DISTRICT COUNCIL Road Information deriveJ from RAMM cadastre boon-aies sosced from Land Information New Zealand under CC-By Innegery SOL-cedfrom NZAerial M*J*Png andbr W kato Resjona Counci





Waikato

Freedom Camping

Description: Patterson Park

Map Reference: Wdc_2016_13

Legend

Parcel

FreeCamp

Prohibited



COPYRIGHT@ WAIKATO DISTRICT COUNCIL Road Information derive J from RAMM cadastre boon<aies sosced frcm Land Informetion New Zealand under CC-By
Nnegery SOL-cedfrom NZAerial M*J*Png
andbr W kato Resjona Counci





Description: Horotiu Bridge Carpark

Map Reference: Wdc_2016_14

Legend

Parcel

FreeCamp

Prohibited



COPYRIGHT® WAIKATO DISTRICT COUNCIL Road Information derive J from RAMM cadastre boon-aies sosced from Land Informetion New Zealand under CC-By hnegery SOL-cedfrom NZAerial M J Png and br W kato Resjona Counci





Description: Waingaro Road-Hakarimata Track

Map Reference: Wdc_2016_15

Legend

Parcel

FreeCamp

Prohibited



COPYRIGHT® WAIKATO DISTRICT COUNCIL Road Incrmation derive J from RAMM cadastre boon ales sosced from Land Informetion New Zealand under CC-By Innegery SOL-coed from NZAerial MJPng andbr W kato Resjona Counci





Description: Brownlee Avenue

Map Reference: Wdc_2016_16

Legend

Parcel

FreeCamp

Prohibited



COPYRIGHT® WAIKATO DISTRICT COUNCIL Road Information deriveJ from RAMM cadastre boon-caies sosced from Land Informetion New Zealand under CC-By Innegery SOL-cedftrom NZ-Aerial MJPng andbr W kato Resjona Counci





Description: Hopuhopu Reserve

Map Reference: Wdc_2016_17

Legend

Parcel

FreeCamp

Prohibited



COPYRIGHT® WAIKATO DISTRICT COUNCIL Road Information deriveJ from RAMM cadastre boon-aies sosced from Land Information New Zealand under CC-By hnegery SOL-coef from NZAerial MJ/Png andbr W kato Resjona Counci





Description: Maraetai Bay Road

Map Reference: Wdc_2016_18

Legend


Parcel

FreeCamp

Prohibited



COPYRIGHT® WAIKATO DISTRICT COUNCIL Road Information derive J from RAMM cadastre boon-aies sosced from Land Informetion New Zealand under CC-By Innegery SOL-cedfrom NZAerial M J Png andbr W kato Resjona Counci





Description: Ngaruwahia The Point

Map Reference: Wdc_2016_19

Legend

Parcel

FreeCamp

Prohibited

Restricted



COPYRIGHT® WAIKATO DISTRICT COUNCIL Road Information derive J from RAMM cadastre boon-aies sosced from Land Informetion New Zealand under CC-By Innegery SOL-cedftrom NZAerial M J Png and br W kato Resjona Counci





Description: St Stephens Avenue- Tuakau

Map Reference: Wdc_2016_20

Legend

Parcel

FreeCamp

Restricted



COPYRIGHT® WAIKATO DISTRICT COUNCIL Road Incrmation derive J from RAMM cadastre boon ales sosced from Land Informetion New Zealand under CC-By Innegery SOL-ceaf from NZ Aerial M J Png and br W kato Resjona Counci





Description:
Onewhero Domain

Map Reference: Wdc_2016_21

Legend

Parcel

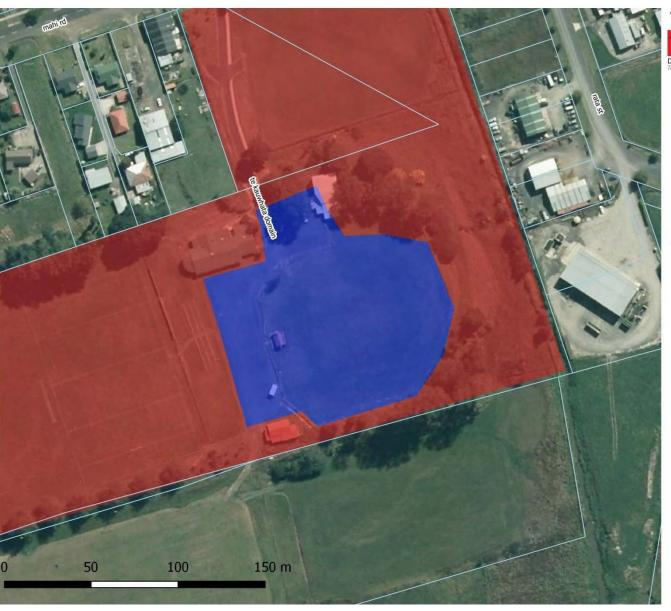
FreeCamp

Prohibited

- Non Self Contained



COPYRIGHT@ WAIKATO DISTRICT COUNCIL Road Information derive J from RAMM cadastre boon-aies sosced from Land Informetion New Zealand under CC-By Innegery SOL<cedfrom NZAerial M J Png andbr W kato Resjona Counci





Description: Te Kauwhata Domain

Map Reference: Wdc_2016_22

Legend

Parcel

FreeCamp

Prohibited

- Non Self Contained



COPYRIGHT® WAIKATO DISTRICT COUNCIL Road Information derive J from RAMM cadastre boon aires sosced from Land Information New Zealand under CC-By hnegery SOL coed from NZAerial M'JPng andbr W kato Resjona Counci





Description: Sunset Beach, Port Waikato

Map Reference: Wdc_2016_25

Legend

Parcel

FreeCamp

Prohibited



COPYRIGHT@ WAIKATO DISTRICT COUNCIL Road Information deriveJ from RAMM cadastre boon-caies sosced from Land Information New Zealand under CC-By Imagery SOL-ced from NZ Aerial M*JPng andbr W kato Resjona Counci





Description: Greenslade Road

Map Reference: Wdc_2016_26

Legend

Parcel

FreeCamp

Prohibited



COPYRIGHT® WAIKATO DISTRICT COUNCIL Road Incrmation deriveJ from RAMM cadastre boon-cales sosced from Land Infornnetion New Zealand under CC-By Innegery SOL-cedfrom NZAerial M JPng andbr W kato Resjona Counci





Description: Earles Place

Map Reference: Wdc_2016_27

Legend

Parcel

FreeCamp

Prohibited



COPYRIGHT® WAIKATO DISTRICT COUNCIL
Road Incrmation derive J from RAMM
cadastre boon<aises sosced from
Land Information New Zealand under CC-By
Innegery SOL<a href="Color: Bright Sol and by Wato Resjona Counci





Description: Raglan Cbd

Map Reference: Wdc_2016_ 28

Legend

Parcel

FreeCamp

Prohibited







Description: Raglan Wharf

Map Reference: Wdc_2016_29

Legend

Parcel

FreeCamp

Prohibited



COPYRIGHT® WAIKATO DISTRICT COUNCIL
Road Information derive J from RAMM
cadastre boon-aies sosced from
Land Informetion New Zealand under CC-By
hnegery SOL-ceaf from NZAerial M*J*Png
andbr W kato Resjona Counci





Description: Lorensen Bay Road, Sunshine Rise

Map Reference: Wdc_2016_30

Legend

Parcel

FreeCamp

Prohibited



COPYRIGHT® WAIKATO DISTRICT COUNCIL Road Information deriveJ from RAMM cadastre boon-caies sosced from Land Information New Zealand under CC-By Imagery SOL-ced from NZAerial M J Png andbr W kato Resjona Counci



Open Meeting

To Taupiri Community Board

From Tony Whittaker

Chief Operating Officer

Date 17 November 2020

Prepared by Sharlene Jenkins

Executive Assistant

Chief Executive Approved Y

Reference/Doc Set # GOV0506

Report Title Year to Date Service Request Report

I. EXECUTIVE SUMMARY

To update the Board on the Year to Date Service Request Report to 30 September 2020.

2. RECOMMENDATION

THAT the report from the Chief Operating Officer be received.

3. ATTACHMENTS

Year to Date Service Request Report for Taupiri Community Board


Page I Version 4.0

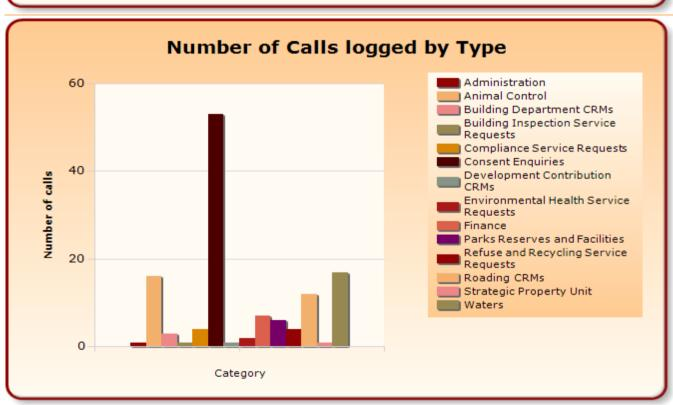
Date Range: 01/07/2020 to 30/09/20


Waikato

The success rate excludes Open Calls as outcome is not yet known.

11/17/2020 12:06:04 PM









			Ор	en	Clos		
Closed Calls are those calls logged during the time period that are now closed.	Open Calls are all the calls open and may have been logged at any time.	Number of Calls	Open Calls Over	Open Calls Under	Closed Calls Over	Closed Calls Under	Success Rate
Administration							
	Summary	1				1	100.00%
	Pro rated rates for the period	1				1	100.00%
A	xx to xx	·				'	100.0070
Animal Control	Summoni	40				40	400.000/
	Summary Animal Charges	16	2	1		13	100.00% 100.00%
	Dog Property Visit	2	1			1	100.00%
	Dog Straying - Current	5	'			5	100.00%
	Dog Straying - Historic	1		1		<u> </u>	0.00%
	Dog/Animal Missing	2		· ·		2	100.00%
	Dogs Barking Nuisance	1				 1	100.00%
	Livestock Trespassing -		4				
	Current	3	1			2	100.00%
Building							
Department CRMs	Summary	3				3	100.00%
5	PEO General Enquiry	3				3	100.00%
Building Inspection Service Requests		_					100 000/
Service Requests	Summary Building Inspection Service	1				1	100.00%
	Requests	1				1	100.00%
Compliance	reduced						
Service Requests	Summary	4				4	100.00%
	Compliance - Animal By Law	2				2	100.00%
	Compliance - Unauthorised	1				1	100.00%
	Activity Illegal parking						
Consent Enquiries	lilegal parking	1				1	100.00%
Consent Enquiries	Summary	53		4	9	40	81.63%
	Planning Process	4		4	1	3	75.00%
	Property Information Request	15		2	1	12	92.31%
	Zoning and District Plan Enquiries	34		2	7	25	78.13%
Development	Liquinos						
Contribution CRMs	Summary	1				1	100.00%
	Development Contribution	1				1	100.00%
	Enquiries	'				I	100.00%
Environmental Health Service							
Requests	Summary	2				2	100.00%
	Noise complaints straight to contractor	2				2	100.00%
Finance				_			
	Summary	7		1		6	100.00%
Dorko Pasarras	Rates query	7		1		6	100.00%
Parks Reserves and Facilities	Cummary				4		00 000/
ana i aciiiues	Summary Parks & Reserves - Buildings	6			1	5	83.33%
		1				1	100.00%
	Parks & Reserves - Cemetery Complaints (not mowing	1			1		0.00%
	Parks & Reserves - Reserve Issues	4				4	100.00%

Refuse and		51					
Recycling Service	Summary	4				4	100.00%
Requests	Inorganic Non-Collection	1				1	100.00%
	Recycling Not Collected	1				1	100.00%
	Refuse - Non-Collection	1				1	100.00%
	Refuse & Recycling Enquiries	1				1	100.00%
Roading CRMs							
	Summary	12		4		8	100.00%
	Footpath Maintenance - Non_Urgent	1				1	100.00%
	New Vehicle Entrance Request	4		1		3	100.00%
	Request 4 new street light path sign etc	1		1			0.00%
	Road Safety Issue Enquiries	1		1			0.00%
	Roading Work Assessment Required - OnSite 5WD	3		1		2	100.00%
	Routine Roading Work Direct to Contractor 5WD Comp	2				2	100.00%
Strategic Property							
Unit	Summary	1				1	100.00%
	Paper Roads Enquiries CRM	1				1	100.00%
<i>Naters</i>							
	Summary	17				17	100.00%
	3 Waters Enquiry	5				5	100.00%
	Drinking Water Final Meter Read	7				7	100.00%
	New Drinking Storm Waste water connections	1				1	100.00%
	No Drinking Water	2				2	100.00%
	Stormwater Property Flooding	2				2	100.00%
Total		128	2	10	10	106	91.38%



Open Meeting

To Taupiri Community Board

From Alison Diaz

Chief Financial Officer

Date | 19 November 2020

Prepared by | Jean de Abreu

Support Accountant

Chief Executive Approved Y

Reference/Doc Set # | GOV0506

Report Title Discretionary Fund Report to 19 November 2020

I. EXECUTIVE SUMMARY

The purpose of this report is to update the Taupiri Community Board ("the Board") on the Discretionary Fund Report to 19 November 2020.

At the Board's last meeting on 19 October 2020, the Board asked staff to return the sum of \$700 to its funding pool and this was recorded as an action.

All movements of discretionary funds require a Board resolution.

The Board are asked to consider the recommendation below and resolve to return \$700 originally committed to the making of crosses for ANZAC Day 2019 (TCB1808/04) to its discretionary fund.

2. RECOMMENDATION

THAT the report from the Chief Financial Officer be received;

AND THAT the Taupiri Community Board resolves to return \$700.00 originally committed to the making of crosses for ANZAC Day 2019 (Resolution TCB1808/04) to the Boards discretionary fund.

3. ATTACHMENTS

Discretionary Fund Report to 19 November 2020

Page I Version 4.0

TAUPIRI COMMUNITY BOARD DISCRETIONARY FUND REPORT 2020/21 (July 2020 - June 2021)

				GL	1.208.1704	
2020/21 Annu						1,624.00
Carry forward	1 from 2019/20					4,740.00
	Total Funding					6,364.00
Income						
Total Income						-
Expenditure						
Total Expend	iture					-
N.F.P.	2					
Net Funding I	Remaining (Excluding commitments)					6,364.00
			Amount	Amount		
Commitment			including GST	excluding GST		
19-Oct-20	Allocated to Chair to purchase miscellaneous items (TCB1708/03)	TCB1708/03		100.00		
	Less: Expenses - Jo Morley		-	(20.91)		70.00
				79.09		79.09
07-Sep-20	Payment to Heart Saver in the amount of \$383.00 (excluding GST) for	TCB2009/04				
	the maintenance and update of the AED machine – Annual Performance Verification					383.00
13-Aug-18	Making of crosses for ANZAC Day 2019 (\$1000 including GST	TCB1808/04				
	committed in total).		1,000.00	869.57		
19-Oct-20	Payment to MENZSHED Huntly in the amount of \$300 (including GST) for the construction of 50 ANZAC crosses.	TCB2010/04				
	(Taken from above commitment).		300.00	260.87		260.87
	Balance of ANZAC Day commitment		700.00	608.70	•	608.70
Total Commi	tments					1,331.66
Net Funding R	emaining (Including commitments)					5,032.34
	· · · · · · · · · · · · · · · · · · ·					-,



Open Meeting

To Taupiri Community Board

From | Clive Morgan

General Manager Community Growth

Date | 11 November 2020

Prepared by Lianne van den Bemd

Community Development Advisor

Chief Executive Approved Y

DWS Document Set # | GOV0506 / 2936524

Report Title | Works and Issues Report - November 2020

I. EXECUTIVE SUMMARY

To update the Taupiri Community Board on issues arising from the previous meeting and on contracts and projects underway in Taupiri.

2. RECOMMENDATION

THAT the report from the General Manager Community Growth be received.

3. ATTACHMENT

Taupiri Community Board's Works and Issues Report – November 2020

Page I Version 4.0

Taupiri Community Board's Works and Issues Report - November 2020

	Issue and Action	Area	Status Update
I	Moss on Orini Road	ТСВ	Completed. Does the board wish to remove this item from the report?
	July meeting Item 6.2 Management of moss on Orini Road		
	Action: Staff to address the management of moss on Orini Road and update the Board.		
	August meeting This matter has now been logged as a service request.		
	October meeting Completed. Does the board wish to remove this item from the report?		
2	Community Plan	ТСВ	Completed. Does the board wish to remove this item from the report?
	July meeting Item 6.2 Community Plan requires updating.		
	Action: Chair to contact staff in relation to Community Plan update.		
	August meeting Chair has sent email to Melissa Russo, awaiting her reply. Chair understands if Council want to wait until COVID-19, Level 2 has been lifted.		
	Melissa has advised that she will send the Chair a word formatted Community Plan document to start updating.		
	Work had been carried out on the development of the Taupiri Community Plan.		

Page 2 Version 4.0

	Issue and Action	Area	Status Update
	Action: Board to hold a workshop on the Community Plan.		
	October meeting Workshop to be confirmed at the board's next meeting 19 October 2020.		
3	Taupiri School Updates	ТСВ	No update to date, item to remain on report.
	July meeting Action Item 7.2 Ms Ormsby-Cocup to contact Taupiri school management about the painting of green boxes and murals on other buildings in Taupiri by the school children and to report back to the Board. August meeting Ms Ormsby-Cocup to provide a verbal update at the meeting.		
	Action Item 6.6 Action: Cr Patterson to speak with staff and report back to the Board about speed levels and road safety, in consultation with the Chair and Ms Ormsby-Cocup.		
	October meeting Green boxes – Mural paintings TBA. Board to set a date at the next meeting 19 October 2020.		
	The Chair has met with Gareth Bellamy (from Council's Roading team) and Cr Patterson regarding the road outside the school and the speed limit.		
	The board met with Gareth Bellamy on 5 October 2020 to look at options regarding how to minimise the speed		

Page 3 Version 4.0

	Issue and Action	Area	Status Update
	limit in and around Taupiri. This item will remain on TCB's W&I report until a solution has been agreed on.		
4	August meeting Action Item 6.4 Action: Staff to add surface maintenance at Gordonton Bridge footpath and 31 Great South Road.	Service Delivery	Staff advise service requests need to be logged through the Council process so they can be actioned accordingly, as they do not belong on a Works and Issues report.
	This item has been logged as an issue by the Chair.		
	October meeting		
	 SHI / Gordonton Road bridge footpath requires clearing and tiding up, it is currently very slippery due to wet weather conditions. 		
	Road outside 31 Great South Road is heaving in the middle.		
	Agenda Item 6.3 Action: Staff to provide an update by email to the Board members on all logged reports from the previous six months.		
5	Hall Committee	Service Delivery	Staff contacted Deirdre McDonald who contacted all Hall Committees requesting a spring-clean to be undertaken as soon as possible.
	August meeting Action Item 6.4 Action: Cr Gibb to ask the Hall Committee about the Hall needing a spring clean.		

Page 4 Version 4.0

	Issue and Action	Area	Status Update
	October meeting Cr Janet Gibb has spoken to the hall committee secretary (Val Windsor) to advise that the hall needs a spring clean. Action Item 6.2 Action: Staff to contact Deirdre McDonald to ask that an email be sent out to all Hall Committees suggesting a spring clean of halls		
6	Taupiri Expressway 100km speed sign August meeting	ТСВ	The 80km sign was temporary while construction was underway. Does the board wish to remove this item from the report?
	100km speed sign for Taupiri Expressway off ramps entering Taupiri and the service station.		Does the board wish to remove this item from the report.
	Action Item 6.5 Action: Cr Patterson to investigate the speed sign issue and report back to the Board.		
	October meeting Cr Eugene Patterson has given a verbal update at the meeting 19 October 2020 regarding speed limits in and around Taupiri.		

Page 5 Version 4.0

	Issue and Action	Area	Status Update
7	August meeting The Board had been approached, with the proposal for a Maaori cultural centre in Taupiri. Action Item 6.6 Action: Board to hold a workshop on potential of Maaori cultural centre. October meeting The board to set a date at the next meeting being held on 19 October 2020.	ТСВ	Further discussions with the marae will be required in 2021 regarding a possible storytelling board on the walkway and at Hopuhopu.
8	October meeting Suggested planting in April 2021, to advise of suitable planting locations. Agenda Item 6.3 Action: Ms Morley to contact Kim Wood (staff) about suitable daffodil planting locations and to request contact details for City Care in relating to harvesting of plantings that may be repurposed in the community.	Ms Morley	Ms Morley to a give a verbal update to the board at the meeting on 30 November.
9	Proposal for Walkway and Cycle Track in Taupiri October meeting Agenda Item 6.3 Action: Cr Patterson and Chair to engage with Mr Craig Graham and Mr Fraser Graham on potential pathways on their land for the Walkway and Cycle Track.	Cr Patterson / Chair	Cr Patterson to provide a verbal update to the board at the meeting on 30 November, about some changing dynamics with rail and dates.

Page 6 Version 4.0

	Issue and Action	Area	Status Update
10	10 Murphy Lane gates		Cr Gibb noted the Murphy Lane gate installation was rectified. Staff have
	Workmanship was not up to standard. Staff had suggested a staggered gate be erected.		requested an addition of a kissing gates structure around the pedestrian access. The contractor has put in a quote for the work.
	Agenda Item 6.5		
	Action: Cr Gibb to follow up with staff on Murphy Lane gate installation.		

Service request reminder:

For all service requests submitted through Council's website, it is important to select your preferred method of communication, so that Council can contact you about your request and inform you about its progress.

Job log numbers:

Note: Job log numbers should only be referenced beside actions if an issue is ongoing.

Page 7 Version 4.0

Community Projects Update

Huntly Railway Station

Construction is on track for an end of November completion with just some minor works planned for December. Blessing of the Station by local lwi is planned for 10 December.

The start of the train service will likely be February due to KiwiRail line upgrades.



Completed railway platform



Park and Ride pavement nearing completion

Page 8 Version 4.0



Open Meeting

To Taupiri Community Board

From Gavin Ion

Chief Executive

Date | 16 October 2020

Prepared by Grace Brady

Democracy Advisor

Chief Executive Approved Y

Reference # GOV0507

Report Title | Schedule of Meetings

I. EXECUTIVE SUMMARY

The purpose of this report is to seek the Board's approval to the proposed schedule of Board meetings for 2021.

The Taupiri Community Board, at its inaugural meeting in November 2019, agreed to meet on a six-weekly meeting cycle for the duration of the 2019-2022 triennium, to align with the schedule of meetings for Council and Council committee meetings. This meeting cycle has enabled staff to have sufficient time between meetings to address actions and fully report back to the next Board meeting, which leads to better decision-making by the Board and better outcomes for the community.

Attached to this report is the proposed schedule of meetings for 2021, which is based on the 2020 meeting cycle. The Board may wish to meet between each board meeting with a workshop, to discuss its work programme and connect with its community.

Page I Version 5

2. RECOMMENDATION

THAT the report from the Chief Executive be received;

AND THAT the Taupiri Community Board continues to hold its meetings at 6.00pm on a six-weekly cycle in 2021, on the following dates:

- Monday 15 February 2021
- Monday 29 March 2021
- Monday I0 May 2021
- Monday 21 June 2021
- Monday 2 August 2021
- Monday 13 September 2021
- Tuesday 26 October 2021
- Monday 6 December 2021

3. ATTACHMENTS

Attachment I – Proposed 2021 Calendar - Community Board Schedule of Meetings (TCB)

Page 2 Version 4.0

Waikato District Council - Schedule of Meetings 2021

	1	January	1	February		March	April	7 [May	June		e of Meetings 202 July			August		September		October	November		December	\neg
Mon		January	1	rebluary	1	Warch	April	-	ividy	Julie	Mon	July			August		September			1 Council		December	Mon
Tue			2		2				1		Tue									2			Tue
Wed			3		3			1	2		Wed					1		_		3	1		Wed
Thur			4		4	1		1 1	3	1	Thur	1				2				4	2		Thur
Fri	1	New Year's Day	5		5	2	Good Friday		4		_	2				3		1		5	3		Fri
Sat	2	new rear 5 buy	6	Waitangi Day	6	3		1	5		_	3				4		2		6	4		Sat
Sun	3		7	Waltarig: Day	7	4		2	6			4		1		5		3		7	5		Sun
Mon	4		8	Waitangi Day Observed	8	5	Easter Monday	3	7	Queen's Birthday	Mon	5		2		6		4		8	6	ТСВ	Mon
Tue	5		9		9	6	Council	4	8	,	Tue	6		3		7		5		9	7		Tue
Wed	6		10		10	7		5	9			7		4		8		6		10	8		Wed
Thur	7		11		11	8		6	10		Thur	8		5		9		7		11	9		Thur
Fri	8		12		12	9		7	11		Fri	9		6		10		8		12	10		Fri
Sat	9		13		13	10		8	12		Sat :	.0		7		11		9		13	11		Sat
Sun	10		14		14	11		9	13		Sun :	1		8		12		10		14	12		Sun
Mon	11		15	ТСВ	15	12		10	TCB 14		Mon :	.2		9	Council	13	TCB	11		15	13	Council	Mon
Tue	12		16		16	13		11	15		Tue :	.3	1	10		14		12		16	14		Tue
Wed	13		17		17	14		12	16		Wed	.4	1	11		15		13		17	15		Wed
Thur	14		18		18	15		13	17		Thur :	.5	1	12		16		14		18	16		Thur
Fri	15		19		19	16		14	18		Fri :	.6	1	13		17		15		19	17		Fri
Sat	16		20		20	17		15	19		Sat :	.7	1	14		18		16		20	18		Sat
Sun	17		21		21	18		16	20		Sun :	.8	1	15		19		17		21	19		Sun
Mon	18		22	Council	22	19		17	Council 21	TCB	Mon :	.9	1	16		20	Council	18		22	20		Mon
Tue	19		23		23	20		18	22		Tue 2	10	1	17		21		19		23	21		Tue
Wed	20		24		24	21		19	23		Wed	1	1	18		22		20		24	22		Wed
Thur	21		25		25	22		20	24		Thur 2	2	1	19		23		21		25	23		Thur
Fri	22		26		26	23		21	25		Fri 2	3	2	20		24		22		26	24		Fri
Sat	23		27		27	24		22	26		Sat 2	4	1	21		25		23		27	25	Christmas Day	Sat
Sun	24		28		28	25	ANZAC Day	23	27		Sun 2	15	2	22		26		24		28	26	Boxing Day	Sun
Mon	25				29	TCB 26	ANZAC Day Observed	24	28	Council	Mon 2	16	2	23		27		25	Labour Day	29	27		Mon
Tue	26				30	27		25	29		Tue 2	7	2	24		28		26	TCB	30	28		Tue
Wed	27				31	28		26	30		Wed 2	18	2	25		29		27			29		Wed
Thur	28					29		27			Thur 2	9	2	26		30		28			30		Thur
Fri	29					30		28				10		27				29			31	New Year's Eve	Fri
	30							29			Sat 3	1		28				30					Sat
Sun	31							30			Sun		2	29				31					Sun
Mon								31			Mon			30									Mon
Tue					ш						Tue			31									Tue
		January		February		March	April		May	June		July			August		September		October	November		December	

KEY
Public Holiday
No Meetings
Council Every 6th Monday
Workshops