Waikato District Council

Freedom Camping Bylaw 2023

Waikato District Council, in exercise of its powers under the Freedom Camping Act 2011 and its respective amendments, and all other relevant powers, hereby makes the following bylaw.

Introduction

1.0 Purpose

- 1.1 To protect the Waikato District's unique environment and community from issues associated with freedom camping by regulating freedom camping in areas where it is necessary for the following purposes:
- a) To protect the area
- b) To protect the health and safety of people who may visit the area
- c) To protect access to the area.

2.0 Short title, commencement and application

- 2.1 The bylaw shall be known as the 'Waikato District Council Freedom Camping Bylaw 2023'.
- 2.2 The bylaw shall apply to the Waikato District.
- 2.3 The bylaw shall come into force on 20 November 2023.

Related information

The bylaw is due for review by 20 November 2028.

2.4 The bylaw is made under the authority of section 11 and 11A of the Freedom Camping Act 2011. In addition, other legislation and regulatory tools that regulate and control freedom camping include the Reserves Act 1977, reserve management plans, the Waikato District Plan and other Council bylaws. These should be referred to in conjunction with this Bylaw.

3.0 Related information

3.1 There are comment boxes headed 'related information' within the bylaw. This related information does not form part of the bylaw and may be inserted, changed or removed without any formality.

4.0 Definitions

4.1 For the purposes of this Bylaw, the following definitions shall apply, unless inconsistent with the context:

Act

means the Freedom Camping Act 2011.

Camping Ground

has the meaning given by section 5(3) of the Act.

Related information

As at 7 June 2023, section 5(3) of the Act defines camping ground as:

- (a) a camping ground that is the subject of a current certificate of registration under the Camping-Grounds Regulations 1985; or
- (b) any site at which a fee is payable for camping at the site.

Council

means the Waikato District Council

District

means the Waikato District.

Freedom Camp

has the meaning given by section 5(1), 5(2) and 5(2A) of the Act.

Related information

As at 7 June 2023, sections 5(1), 5(2) and 5(2A) of the Act, where freedom camping is defined, are as follows:

- (1) In this Act, freedom camp means to camp (other than at a camping ground) within 200 m of an area accessible by motor vehicle or within 200 m of the mean low-water springs line of any sea or harbour, or on or within 200 m of a formed road or a Great Walks Track, using either or both of the following:
 - (a) a tent or other temporary structure:
 - (b) a motor vehicle.
- (2) In this Act, freedom camping does not include the following activities:
 - (a) temporary and short-term parking of a motor vehicle:
 - (b) recreational activities commonly known as day-trip excursions:
 - (c) resting or sleeping at the roadside in a motor vehicle to avoid driver fatigue.
- (2A) In this Act, a person is not freedom camping if the person—
 - (a) is a person other than a person who is in New Zealand on the basis of a visitor visa (within the meaning of the immigration instructions); and
 - (b) is unable to live in appropriate residential accommodation; and
 - (c) as a consequence of that inability, is living in either or both of the following:
 - (i) a tent or other temporary structure:
 - (ii) a motor vehicle.

Local Authority Area

has the meaning given in section 6 of the Act.

Related information

As at 7 June 2023, section 6(1) of the Act, where local authority area is defined, is as follows:

- (I) In this Act, local authority area
 - a) means an area of land-
 - (i) that is within the district or region of a local authority; and
 - (ii) that is-
 - (A) controlled or managed by or on behalf of the local authority under any enactment; or
 - (B) an area of NZTA land declared to be a local authority area in accordance with a bylaw made under section 10A; and
 - (b) includes any part of an area of land referred to in paragraph (a); but
 - (c) does not include an area of land referred to in paragraph (a) or (b) that is permanently covered by water.

Self-contained

has the meaning given in section 4 of the Act.

Related information

As at 7 June 2023, section 4 of the Act, where self-contained is defined, is as follows:

(4) In relation to a motor vehicle, means that the vehicle has a valid certificate of self-containment issued in accordance with section 87U(3)(d) of the Plumbers, Gasfitters, and Drainlayers Act 2006 (but see subpart I of Part I of Schedule IAA for the meaning of self-contained during the transitional period.)

Related information

To be certified self-contained, the vehicle must achieve compliance with NZ Standard 5465:2001. The standard can be viewed or printed once for free at this link: https://www.standards.govt.nz/shop/nzs-54652001.

For the avoidance of doubt, the standard requires that a self-contained vehicle be equipped with a toilet that is permanently fixed to the vehicle.

4.2 The Legislation Act 2019 applies to this bylaw.

5.0 Prohibited areas

A person must not Freedom Camp in any prohibited area within the District, as identified in Schedule One of this bylaw.

Related information

The Reserves Act 1977 prohibits camping on all reserves unless it is specifically provided for in an operative reserve management plan.

6.0 Restricted areas

- 6.1 A person may not Freedom Camp in contravention of this clause.
- 6.2 Freedom Camping is restricted in all Local Authority Areas. The restrictions that apply to Freedom Camping in all those areas are:
- a) A person must not Freedom Camp unless they are Freedom Camping in a vehicle that is Self-contained (subject to Clause 6.4).
- b) A person must not Freedom Camp in any one location for more than three consecutive nights in any one month period.
- c) A person must not Freedom Camp within 500 metres of a location in which they have already been freedom camping for up to three consecutive nights in any one month period.
- 6.3 Freedom Camping is further restricted in the areas identified in Schedule Two of this bylaw.
- 6.4 Notwithstanding Clause 6.2(a), a person may only Freedom Camp in a vehicle that is not Self-contained in the Local Authority Areas identified in Schedule Three of this bylaw.
- 6.5 The restrictions that apply in the areas in Schedules Two and Three are:
- a) If Schedule Two or Three specify a designated location in the Local Authority Area, a person must not Freedom Camp in another location in the Local Authority Area.
- b) If Schedule Two or Three specify a maximum number of consecutive nights, that number prevails over Clause 6.2(b) of the bylaw.
- c) If Schedule Two or Three specify a time of day when Freedom Camping is permitted, a person must not Freedom Camp outside of those specified times.
- d) If Schedule Two or Three specify a maximum number of vehicles in a designated location in the Local Authority Area, a person must not Freedom Camp in the area if that number of vehicles are already present when they arrive at the area.

7.0 Prior consent from Council

- 7.1 A person may only Freedom Camp in contravention of Clause 5 or Clause 6 if that person obtains prior written consent of the Council and complies with any conditions of the consent.
- 7.2 A person applying for consent under Clause 7.1 must apply to the Council in writing. The application must:
- a) be made at least 30 days prior to the date on which Freedom Camping is intended to commence; and
- b) include the full legal name of the person applying for the consent and their contact details; and
- c) identify the location or address of the prohibited or restricted area where the Freedom Camping is intended to occur; and
- d) describe the reason the consent is sought; and
- e) be accompanied by any applicable fee set in the Council's schedule of fees and charges.

Related information

Council anticipates the following reasons could be grounds for an application:

- Where Freedom Camping is associated with a special event or occasion occurring in an area, and an exemption is required for the duration of the event or occasion.
- Where there is a good reason for Freedom Camping in an area that cannot be reasonably met in another area.
- Complying with a restriction or prohibition within the bylaw is not reasonable in the circumstances.

Council's fees and charges can be reviewed on the website at:

https://www.waikatodistrict.govt.nz/your-council/plans-policies-and-bylaws/plans/fees-and-charges

7.3 Applications which fulfil the requirements of Clause 7.2 of this bylaw will be considered by Council and may be granted at the Council's discretion. The Council may attach conditions to any consent that is granted.

8.0 Temporary closure of an area to Freedom Camping

- 8.1 The Chief Executive of the Council may temporarily close or restrict Freedom Camping in any area or part of any area where the closure or restriction is considered necessary to:
- a) prevent damage to the Local Authority Area or facilities in the Local Authority Area; or
- b) allow maintenance to the Local Authority Area or facilities; or
- c) protect the safety of persons or property; or
- d) provide for better public access, including in circumstances where events are planned for that Local Authority Area.
- 8.2 The Council will publicise a closure or restriction under Clause 8.1 of this Bylaw in any manner it considers is appropriate to the reason for the closure or restriction. The publicity may occur before the closure or restriction, but only if that is reasonably practicable.

Related information

The Council may publicise a closure or restriction using a sign erected in the area, and/or advertising on the Council's digital channels or on the radio, and/or a public notice in the newspaper.

9.0 Offences

- 9.1 Every person who Freedom Camps or makes preparation to Freedom Camp in a Local Authority Area in breach of any prohibition or restriction in this Bylaw commits an offence under section 20(1) of the Act.
- 9.2 Every person who Freedom Camps, or makes preparations to Freedom Camp, in a Local Authority Area in breach of the conditions of any consent given in accordance with clause 7 of this Bylaw is in breach of a prohibition or restriction in this Bylaw and commits an offence under section 20(1) of the Act.

This bylaw was made pursuant to a resolution passed by the Waikato District Council on 20 November 2023.

THE COMMON SEAL of WAIKATO DISTRICT COUNCIL was hereto affixed in the presence of:

Mayor

Chief Executive



Activity	Key Date	Council Resolution
Bylaw made	20 November 2023	WDC2311/04
Bylaw reviewed		1
Next review due date	20 November 2028	

Schedule One: Prohibited areas for Freedom Camping

- A. Freedom Camping is prohibited on all local authority cemetery areas and their associated carparks. This includes the following:
 - Alexandra Redoubt Cemetery, Alexandra Redoubt Rd, Tuakau
 - Gordonton Cemetery, Gordonton Rd, Gordonton
 - Huntly Kimihia Cemetery, Great South Rd, Huntly
 - Jackson Street Cemetery, 46/44 Jackson St, Ngaaruawaahia
 - Maramarua Cemetery, State Hwy, Maramarua
 - Mercer Cemetery, 15 Glass Rd, Mercer
 - Ngaaruawaahia Old Cemetery, Great South Rd, Ngaaruawaahia
 - Okete Cemetery, Raglan
 - Onewhero Cemetery, Kaipo Flats Rd, Onewhero
 - Orini Cemetery, Orini Rd, Orini
 - Pookeno Cemetery, 60/38 Fraser Rd, Pookeno
 - Pookeno Old Soldiers Cemetery, Helenslee Rd, Pookeno
 - Raglan Cemetery, East St, Raglan
 - Rangiriri Cemetery, Te Wheoro Rd, Rangiriri
 - Rangiriri Historic War Cemetery, 7 Rangiriri Rd, Rangiriri
 - Taupiri Cemetery, Gordonton Rd, Taupiri
 - Te Mata Cemetery, Te Papatapu Rd, Raglan
 - Tuakau Cemetery, Alexandra Redoubt Rd, Tuakau
 - Waerenga Cemetery, Keith Rd, Waerenga
 - Waiterimu / Matahuru Cemetery, Waiterimu Rd, Waiterimu
 - Whatawhata Cemetery, Cemetery Rd, Whatawhata

B. Freedom Camping is prohibited on the Local Authority Areas identified below:

Raglan	
Area Name / Description	Map Reference No.
Manu Bay Reserve and surrounding area 696 Wainui Road, Raglan and that section of Wainui Road adjacent to the Manu Bay reserve.	WDC_2016_01
Tohora Close, Calvert Road, Whale Bay	WDC_2016_02
Ngarunui Beach Reserve, Wainui Reserve 330 Wainui Road, Raglan	WDC_2016_03
Papahua Domain (including the carpark area between Raglan Holiday Park and the Airfield) 61 Marine Parade, Raglan	WDC_2016_04
Cliff Street, Puriri Street From 2 Cliff Street to 1 Puriri Street, Raglan	WDC_2016_05
Riria Kereopa Drive, Wainamu Road	WDC_2016_06
 Wainui Road Turning bay across from 765A Wainui Road; and Wainui Road road reserve 	WDC_2016_07
Wainui Reserve Bush Park carpark (up to and including the roadside), Wainui Road, Raglan	WDC_2023_01
Water treatment ponds, Wainui Road, Raglan	WDC_2023_02
Papanui Point Carpark	WDC_2016_08
Swann Access Road, Ruapuke Beach	WDC_2016_09
Ruapuke Beach Road	WDC_2016_10
Bridal Veil Falls Carpark Kawhia Road, Te Mata	WDC_2016_11
Greenslade Road	WDC_2016_26

Earles Place	WDC_2016_27
Raglan CBD	WDC_2016_28
Raglan Wharf	WDC_2016_29
Lorenzen Bay Road, Sunshine Rise	WDC_2016_30
Aroaro Bay Reserve, John Street, Raglan	WDC_2023_04
Aroaro Bay Reserve and the adjacent footpath and grassed areas along Wallis Street and John Street.	
Ngaaruawaahia	
Area Name / Description	Map Reference No.
Te Huinga o Ngaa Wai (The Point), Ngaaruawaahia	WDC_2016_19
Waikato Esplanade	WDC_2016_12
I-52 Waikato Esplanade.	
Paterson Park	WDC_2016_13
Horotiu Bridge carpark area	WDC_2016_14
Waingaro Road	WDC_2016_15
Section at end of Hakarimata track	
Brownlee Ave	WDC_2016_16
Hakarimata Track carpark area	
Hopuhopu	WDC_2016_17
451-477 Old Taupiri Road Hopuhopu	
Port Waikato	
Area Name / Description	Map Reference No.
Maraetai Bay Reserve	WDC_2016_18
Maunsell Road	
Sunset Beach carpark	WDC_2016_25
Maunsell Rd	

Schedule Two: Restricted areas for Freedom Camping

The following areas have specific restrictions for Freedom Camping.

Area Name / Description	Restriction	Map Reference No.
Te Huinga o Ngaa Wai (The Point), Ngaaruawaahia Lower Waikato Esplanade	Location is restricted to a designated location. The designated location cannot be used if it is required for events.	WDC_2016_19
St. Stephens carpark, Tuakau 8 St Stephens Avenue.	Sign posted part of car park only. Permitted camping hours between 6pm and 10am. Maximum stay of two nights.	WDC_2016_20

Schedule Three: Designated areas for Freedom Camping for vehicles that are not Self-contained

Vehicles that are not Self-contained may only Freedom Camp for a maximum of two nights in the areas that are specified in the table below. Self-contained vehicles may also be used to Freedom Camp in these areas.

Area Name / Description	Restriction	Map Reference No.
Onewhero Domain 14 Hall Road	Location is restricted to a designated area. The designated area cannot be used if it is required for events.	WDC_2016_21
Te Kauwhata Domain Mahi Road	Location is restricted to a designated area. The designated area cannot be used if it is required for events.	WDC_2016_22

Schedule I Maps of Prohibited Areas Raglan



Freedom Camping Bylaw Legend Freedom camping site status: Prohibited Parcel boundary Waikato District Council Printed 20 Oct 2023 Cadastre Boundaries and addresses: LINZ Aerial photography: WDC Projection: NZTM2000 Ref: ME47522 Tohora Close, Calvert Road, Whale Bay Map number: WDC_2016_02



Freedom Camping Bylaw 200 m Freedom camping site status: Prohibited Parcel boundary Waikato District Council Printed 20 Oct 2023 Cadastre Boundaries and addresses: LINZ Aerial photography: WDC Projection: NZTM2000 Ref: ME47522 Papahua Domain Map number: WDC_2016_04


Freedom Camping Bylaw



Freedom Camping Bylaw



Freedom Camping Bylaw 60 Legend Freedom camping site status: Prohibited Parcel boundary Waikato District Council Printed 20 Oct 2023 Cadastre Boundaries and addresses: LINZ Aerial photography: WDC Projection: NZTM2000 Ref: ME47522 Wainui Road Map number: WDC_2016_07


















Freedom Camping Bylaw 100 Legend Freedom camping site status: Prohibited Parcel boundary

Raglan CBD

Map number: WDC_2016_28

Waikato D Waikato District Council Printed 20 Oct 2023 Cadastre Boundaries and ac Aerial photography: WDC Projection: NZTM2000 Ref: ME47522

Freedom Camping Bylaw WallisSt Legend Freedom camping site status: Prohibited Parcel boundary





Freedom Camping Bylaw 140 m Legend Freedom camping site status: Prohibited Parcel boundary

Aroaro Bay Reserve, John St, Raglan

Map number: WDC_2023_04

Waikato District Council Printed 20 Oct 2023 Cadastre Boundaries and addresses: LINZ Aerial photography: WDC Projection: NZTM2000 Ref: ME47522

Ngaaruawaahia









Freedom Camping Bylaw Legend Freedom camping site status: Prohibited Parcel boundary

Horotiu Bridge Carpark

Map number: WDC_2016_14



Waikato District Council Printed 20 Oct 2023 Cadastre Boundaries and addresses: LINZ Aerial photography: WDC Projection: NZTM2000 Ref: ME47522



Freedom Camping Bylaw



Freedom camping site status:



Prohibited



Parcel boundary



Brownlee Avenue

Map number: WDC_2016_16

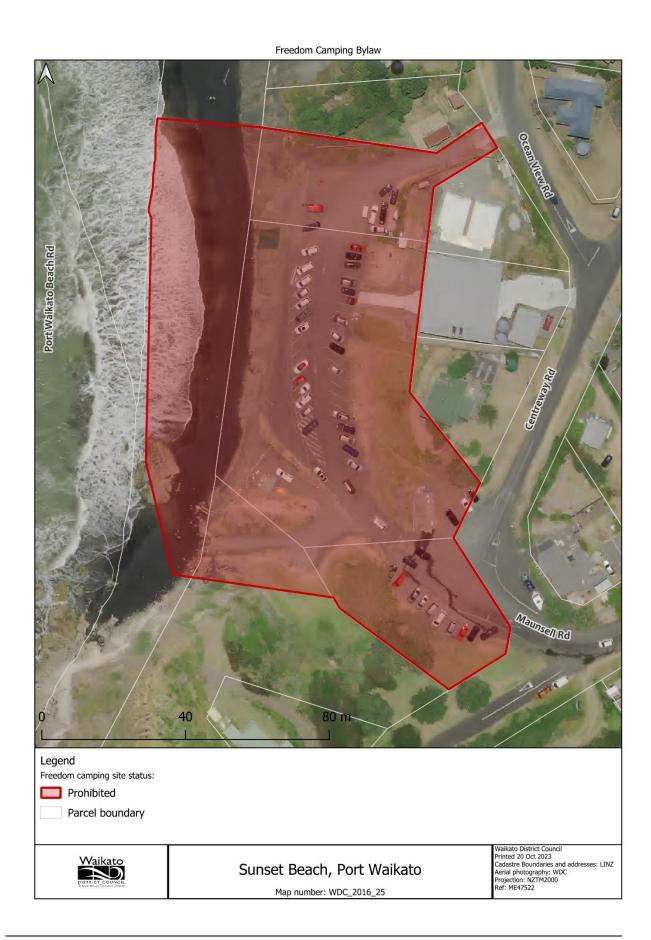
Waikato District Council Printed 20 Oct 2023 Cadastre Boundaries and addresses: LINZ Aerial photography: WDC Projection: NZTM2000 Ref: ME47522

Freedom Camping Bylaw



Port Waikato





Schedule 2 Restricted Maps Ngaaruawaahia



Tuakau



Schedule 3 Maps of areas for Freedom Camping for vehicles that are not Self-contained

Onewhero



Te Kauwhata

