## **EXECUTIVE SUMMARY**

The Waikato District Council commissioned the development of a Blueprint for the district. The Blueprint was developed and delivered through a series of intensive consultation and Inquiry-By-Design workshops between July and November 2018.

The aim of the Blueprint is to provide a high-level 'spatial picture' of how the district could progress over the next 30 years, address the community's social, economic and environmental needs, and respond to its regional context.

The Blueprint will provide the Waikato District Council with an effective and legible tool to move from vision to strategy, and from strategy to action by setting out specific, prioritised initiatives at the district and local level.

## **District Blueprint 2019 Vision**

The Waikato District Blueprint works to achieve the overall vision established by the Council for the district:

"Liveable, Thriving and Connected Communities / He noohanga aahuru, he iwi whai ora, he hapori tuuhono tahi".

## **District Blueprint 2019 themes**

To achieve the vision and respond to the opportunities identified through the process, nine district-wide themes were developed. Each theme has a series of associated of initiatives. The nine themes are as follows:

1. Identity: create a world class Waikato River

- corridor identity and strengthen Raglan's local character.
- Nature: protect the natural environment with revegetated biodiversity links and clean waterways.
- 3. **Iwi**: build on the Joint Management Agreements and other agreements, celebrate Maaori culture, and promote the use of Te Reo.
- Communities: strengthen, enable and connect local communities and citizens, and support those most in need.
- 5. **Growth**: direct cohesive growth outcomes which support all community needs.
- Economy: support the rural and urban economy, and attract more visitors, entrepreneurs, and employment uses.
- 7. **Transport**: leverage value off accessibility, help those disadvantaged by a lack of transport options, prepare for future passenger rail.
- 8. **Infrastructure**: develop and maintain efficient infrastructure that is environmentally clean and will serve the community well into the future.
- Governance: devolve some decision making, and engage more effectively at community and Hapuu level.

## **Local Area Blueprints 2019**

In addition to the nine district-wide themes and related initiatives, 15 Local Area Blueprints have been developed. These focus on initiatives, also arranged under the nine themes, that address the specific needs of each settlement within the district.

The comprehensive list of initiatives for each place is included in **Section 4** of this report. The following are examples of initiatives for each local area:

- → Tuakau: town centre improvements and review of industrial land provision.
- → Pookeno: town centre strategy that covers retail,

- community and employment needs.
- → **Mercer**: village centre development and community facilities.
- → Meremere: social and employment initiatives.
- → Te Kauwhata and Rangiriri: town centre development, school move and integrated growth approach.
- → Ohinewai: lifestyle character protection, support the school, and integrated approach, should industrial uses occur.
- → Huntly: employment and youth initiatives, with town centre improvements after revocation of SH1.
- → **Taupiri**: village centre improvements, and new industrial and commercial land provision.
- → Ngaaruawaahia: community and employment initiatives, town centre and wider amenity enhancements
- → **Horotiu**: town centre development, and new industrial and commercial land provision.
- → Te Kowhai: village centre connections, and walking and biodiversity link with the Waipa River.
- → Whatawhata: resolve the SH roundabout, additional commercial land and community facilities.
- → Raglan: town centre and wider amenity enhancements, social and employment initiatives.
- → **Tamahere**: walking, cycling, and biodiversity links, and zero waste initiatives.
- → **Matangi**: village centre improvements and commercial land provision.

## Port Waikato and Gordonton Local Area Blueprint 2022

The Port Waikato and Gordonton Local Area Blueprints are an addition to the Waikato District Blueprint completed in 2019, which has been endorsed by the Council and is being implemented.

## Port Waikato and Gordonton Local Area Blueprint process

In 2021 the Council identified the need to expand the Blueprint by adding two more Local Area Blueprints, one for Port Waikato and one for Gordonton. The process to develop the Local Area Blueprints has consisted of the following stages:

- → Input gathering in December 2021 May 2022
- → Prioritisation in May 2022 June 2022
- → Decision making and documentation in July 2022 August 2022.

## Port Waikato and Gordonton Local Area Blueprint outcomes

The vision and key initiatives for each of these local areas are outlined below. Initiatives marked as 'Continuation initiatives' are those that are already planned or currently being undertaken and funded, and are identified by the community as strategically important.

#### **Port Waikato**

A place with a rich history and natural beauty where the community is provided for and visitors are welcomed

Continuation initiatives for Port Waikato:

→ Continue the erosion / resilience planning project, including regular clean-ups of debris,

- and provide ongoing clarity on what is being done.
- → Continue the planned construction and / or upgrades of playgrounds at Cobourne Reserve, Maraetai Bay, and Cordyline Road / Phillips Reserve.
- Continue to maintain the entry road into Port Waikato in light of erosion and subsidence.
- Continue the public toilet upgrade and relocation at Sunset Beach.

#### *Top* initiatives for Port Waikato:

- → Undertake a public realm upgrade at the wharf area to make a gateway statement and address the lack of gathering space.
- Erect signage to mark and explain the history and cultural significance of areas and features to mana whenua.
- → Improve road safety in response to speeding and antisocial behaviour on roads, the beach, and in the dunes.
- → Improve stormwater management and especially address drainage issues along Maunsell and Centreway Roads.

#### Gordonton

A compact satellite village with its own unique identity where a close-knit community welcomes visitors

#### Continuation initiatives for Gordonton:

→ Continue to redevelop Hukanui Park with a playground, seating and possible other recreation facilities, while ensuring the history of the heritage buildings in and around the park is celebrated, as well as iwi cultural aspects, considering local reserve status, infrastructure

- limitations, and Building Code requirements.
- → Continue with plans to improve the amenity of Gordonton Road as part of the revocation, including:
  - Lower speed limit, possibly extending from the Peach Road intersection to Hukanui Marae.
  - Improved visibility for traffic exiting Woodlands Road.
  - More and safer crossings and connections for pedestrians and cyclists.
  - Possibly a shared path from the Piako Road intersection to Hukanui Marae.
  - Improved safety conditions at the island at the north-western village entrance.
  - Visual quality improvements.
  - Beautification of both entrances to the village and improve welcoming signage.
- → Continue with the upgrade of College Drive with footpaths and lighting, and provide a timeframe for these works.

#### *Top* initiatives for Gordonton:

- → Facilitate the re-establishment of the markets, including the facilitation of organisational arrangements and the provision of infrastructure to accommodate traffic and parking.
- → Identify if, how much, and where, possible additional residential and commercial land beyond the existing zoning could be located and what this means for infrastructure and the role and design of Gordonton Road.

## **SECTION 1 - INTRODUCTION**

#### 1.1 PROJECT BACKGROUND

The Waikato District Council commissioned Urbanismplus to develop a Blueprint for the Waikato District. This was delivered through a series of intensive consultation and Inquiry-By-Design workshops.

#### **Waikato District Context**

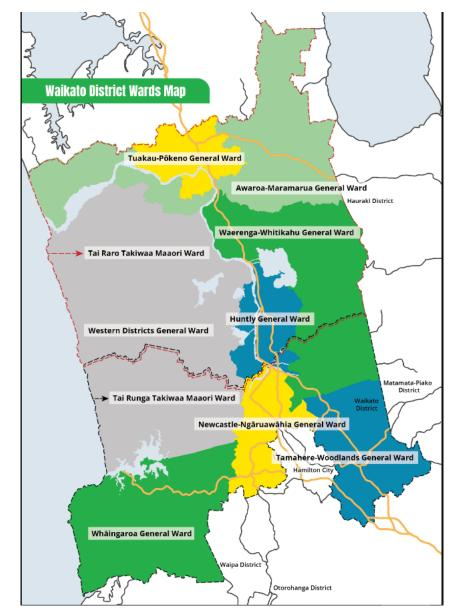
The Waikato District is made up of mainly small settlements surrounded by rural land which is used for a variety of productive and conservation purposes. The wider district has been divided into 10 wards for local governance purposes, refer to **Figure 1-1**.

With Auckland to the north and Hamilton and Tauranga to the south and east, the district plays an increasingly significant role nationally as well as locally. Settlements are generally located in a linear sequence, following State Highway 1 which connects the wider sub region.

The significant Waikato and Waipa Rivers are significant rivers which form a strong part of the district's character. Further contributing to this are the unique western coastline and strong tangata whenua presence.

## 1.2 PROJECT PURPOSE

The aim of the Blueprint project is to provide a high-level 'spatial picture' of how the district could progress over the next 30 years, address the community's social, economic and environmental needs, and respond to its regional context. The work includes addressing local conditions and more immediate needs.



RIGHT FIG. 1-1: Waikato District

#### 1.3 PROJECT OUTPUTS: DISTRICT BLUEPRINT

The project output is a Blueprint for the Waikato District. The Blueprint provides the Council with an effective and legible tool to move from vision to strategy, and from strategy to action.

The Blueprint is a conduit between Council strategies, policies and plans, and places them in an integrated, spatial context.

In addition, the Blueprint aims to provide:

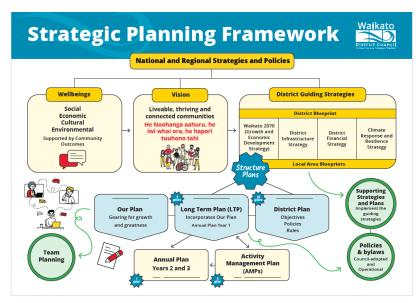
- → Clarity: of direction and certainty for the Council, the community, and the private sector.
- → Integration: of different disciplines (e.g. transport, environmental, community services, urban design, etc.) to achieve enhanced gains.
- → Alignment: between policy and planning directions, and infrastructure investment priorities.

#### 1.4 STATUS OF THE BLUEPRINT

The District Blueprint is one of the district's guiding strategies. It contains proposals for the implementation of the Council's Vision: "Liveable, Thriving and Connected Communities / He noohanga aahuru, he iwi whai ora, he hapori tuuhono tahi".

The status of the Blueprint within the strategic planning framework is diagrammatically depicted in **Figure 1-2**. It informs the district's four key strategies, including its Development / Growth Strategy, Economic Development Strategy, Infrastructure Strategy, and Financial Strategy. These strategies contain more specific information on their respective topic.

The Local Area Blueprints provide place-specific proposals that form part of the District Blueprint. Together with the other guiding strategies indicated, the Blueprint will inform the Long Term Plan, Annual Plan, and District Plan. Most of the proposals in the Blueprint are dependent on the funding decisions in the next Long Term Plan (LTP) or LTP amendment as well as changes to the District Plan.



ABOVE FIG. 1-2: Status of the Blueprint within the strategic planning framework

#### **Councillor commitment**

The Blueprint production is a Council-led process. The outcome will be adopted by the Council and therefore recognised as a legitimate planning document, and part of the Strategic Planning Framework. Funding for the process and towards achievement of its outcomes will be allocated through the Long Term Plan.

## Commitment to ongoing community engagement and input

Waikato District Council (WDC) has philosophically committed to meaningful engagement with the community, evidenced by the fact that it is one of first councils to prepare an Engagement Strategy. A dedicated team, committed to engagement, ensures the process of working with the community is 'business as usual'.

The engagement strategy will be included as a key work stream in the Council's Project Management Framework. It will form an integrated part of the way the Council will plan for, and manage, projects going forward.

## **SECTION 2 - PROJECT PROCESS**

# 2.1 WAIKATO BLUEPRINT 2019 WORKSHOPS

The Waikato Blueprint process commenced in July 2018 with councillor and staff sessions to set the scope for and direction of the project. Local Area Blueprint (LAB) workshops where held in August and October, and the district-wide workshop in November 2018.

#### Local area workshops

The LAB workshops were held first, in order to inform the district-wide workshop. The LABs investigated specific local needs and constraints including land use, transport, environmental and open space, and other infrastructure. A number of towns and villages were covered over ten workshop sessions, attended by approximately 400 members of the public, with each entailing the following activities:

- → Visiting the location.
- → Meeting the community board and / or community committees.
- → Facilitating an evening public workshop.
- → A four-hour design session with Council staff, usually on the morning following the public workshop.

The schedule for the LAB workshops was as follows:

→ **Tuakau**: 15 August 2018 at Tuakau Town Hall, with approximately 40 attendees.

- → **Pokeno and Mercer**: 9 August 2018 at Pokeno Town Hall, with approximately 45 attendees.
- → Meremere: 8 August 2018 at Meremere Community Centre, with approximately 15 attendees.
- → Te Kauwhata and Rangiriri: 6 August 2018 at Te Kauwhata Rugby Football Club, with approximately 60 attendees.
- → Ohinewai: 24 October 2018 at Ohinewai Hall, with approximately 26 attendees.
- → Huntly: 7 August 2018 at Huntly Civic Centre, with approximately 50 attendees.
- → Taupiri, Ngaruawahia, and Horotiu: 11 October 2018 at Ngaruawahia War Memorial Hall, with approximately 40 attendees.
- → Te Kowhai and Whatawhata: 10 October 2018 at Te Kowhai Hall, with approximately 26 attendees.
- → **Raglan**: 9 October 2018 at Raglan Town Hall, with approximately 66 attendees.
- → Tamahere and Matangi: 8 October 2018 at Tamahere Model Country School, with approximately 25 attendees representing Tamahere, Matangi, and Newstead.

The public workshops were effective in gaining ideas, setting the tone for the strategy, and gaining support for the process from the public.

For a brief summary of the consultation feedback, refer to **Section 2.2** and to each of the Local Area Blueprints in **Section 4**. A comprehensive overview of the outputs of the public workshops can be found in **Appendix A**.

Following each public workshop, Council staff and the consultant team reviewed the public workshop outcomes and undertook a design exercise, including highlighting areas of commonality and contradiction, and determining possible initiatives.







This work also included analysis of technical constraints and opportunities, and an evaluation of local social wellbeing (summarised in **Appendix B**), which served as a starting point for gaining a better collective understanding of local strengths and weaknesses, opportunities and constraints. The proposed initiatives for each of the LABs are documented in **Section 4** of this report.

#### **District-wide workshop**

The district-wide workshop was held on 5 - 9 November 2018 at Waikato-Tainui Endowed College in Hopuhopu. Various consultation sessions, including several with iwi representatives, were held in the period July - November 2018.

The workshop involved developing 'place based' concepts and strategies in response to the identified local area opportunities across the district. It explored the bigger-picture context as well as local urban planning responses. The investigation involved all key discipline areas; cultural, infrastructure, transport, growth / zoning, employment, community / social, environmental, communications, GIS, and governance.

Parts of the workshop were attended by the following stakeholders:

- → Waikato District Council staff (including the leadership teams);
- → Waikato District Councillors;
- → Iwi representatives; and
- → New Zealand Transport Agency, Ministry of Business, Innovation and Employment, Ministry of Social Development, District Health Board, Department of Internal Affairs representatives.

The district-wide Blueprint is summarised in **Section 3** of this report, presenting the core district-wide strategic priorities.

#### 2.2 CONSULTATION FEEDBACK

As explained, public workshops were held in locations across the district. While feedback was place-specific, there were a number of more or less universal responses across the different local areas. When asked, 'what is holding your area back?', the following issues were identified (in no particular order):

- → Not enough jobs and skills;
- → Little ability to make more decisions locally;
- → Waste water service and quality;
- → Not enough growth or, conversely, too much growth;
- → Not benefitting from tourists travelling through;
- → Poor public transport; and
- → Lack of affordable housing.

When asked, 'what is your vision for the area?', the following ideas were brought up (in no particular order):

- → Vibrant and bustling towns and villages that form a network and are complementary;
- → New businesses and employment for youth;
- → Be a tourism destination;
- → A healthy environment with recreation and cycling opportunities;
- → More education and training options; and
- → Improved public transport.

As explained, local area-specific feedback is documented in **Section 4**. A comprehensive overview of the outputs of the public workshops can be found in **Appendix A**.

# 2.3 POSSIBLE NEXT STEP: STRATEGIC PLANNING FOR CENTRES

It is expected that, following the District and Local Area Blueprint, there will be a need to undertake strategic planning for several centres within the district. District Development Strategy should be revised and provide a framework for this.

These planning exercises would likely include but not be limited to:

- → Location and extents of retail, employment uses and town centre housing;
- → Public space design including streets;
- → Walkability, parking, vehicle circulation and servicing;
- → Town centre management, events and activation; and
- → Biodiversity and water quality initiatives.

# 2.4 PORT WAIKATO & GORDONTON LOCAL AREA BLUEPRINTS 2022

The process to develop the Port Waikato & Gordonton Local Area Blueprints took place between December 2021 and August 2022 and consisted of the following stages:

- → Input gathering.
- → Prioritisation.
- $\rightarrow\,$  Decision making and documentation.

## **Input Gathering**

This stage consisted of the steps described below.

#### **Public consultation questionnaires**

The initial public consultation process took place via online and hard-copy questionnaires made available in the period December 2021 to February 2022. In-person sessions were not held due to Covid-19 restrictions.

Through these questionnaires the Port Waikato and Gordonton communities where invited to indicate the issues that needed addressing and the opportunities to be pursued in the Blueprint process.

#### Site visits

The WDC project team and consultants visited Port Waikato and Gordonton in February 2022 to investigate place-based issues identified through initial public consultation.

## **Technical workshops**

Technical workshops were held in March 2022. A wide variety of WDC staff representing all relevant technical disciplines met with the consultant team to discuss and clarify the findings from the previous information gathering stages and provide further input on issues to be addressed and ideas to be pursued.

#### **Public consultation sessions**

Two public consultation sessions were held in May 2022. On 3 May approximately 50 members of the Port Waikato community and on 5 May approximately 35 members of the Gordonton community attended public workshops, held locally.

During working sessions in groups as well as plenary presentations and discussions the following questions were addressed and tasks carried out:

- → List challenges: What is holding back your town? How can this be fixed?
- → **List opportunities**: What are the biggest opportunities? How can these be realised?
- → Map related initiatives: considering uses, open spaces, the environment, all modes of traffic, cultural ideas, events, management, and other.

#### **Prioritisation**

This stage consisted of the steps described below.

#### Technical workshops

Following the stage of input gathering, all ideas and suggestions were consolidated and categorised by the consultant team. The WDC and consultant team then met again in May 2022 for technical workshops. During these sessions all ideas were verified, discussed and prioritised. In this process all suggested initiatives were checked for their ability to positively transform the local area as well their deliverability. Those initiatives that scored high on both criteria, or that were considered as catalysts or necessary actions to build on, were given a higher priority.

## **Steering Group discussions**

In June 2022 the proposed initiatives and priorities were discussed with the Blueprint Steering Group. Adjustments were made in response to feedback.

## Public drop-in sessions

Public drop-in sessions took place on 20 June 2022







in Gordonton and on 21 June 2022 in Port Waikato. Members of the public were invited to indicate their preferred priorities for the initiatives identified.

After this, and based on community feedback received, the project team finalised the draft LABs for Port Waikato and Gordonton.

## **Decision making and documentation**

This stage consisted of the steps described below.

## **Councillor workshop**

The draft LABs were presented to the full Council during a workshop on 18 July 2022. A discussion was held and adjustments agreed.

#### **Documentation**

After adjustments, the outcomes of the project were documented and this report produced.

## 2.5 2023 REVIEW

In 2023, a survey was made available to Local Community Boards/Committees and others to inform Waikato District Council which of the Local Area Blueprint initiatives should be considered in Council's 2024-2034 Long Term Plan, which should not be considered in the Long Term Plan, any amendments required, and suggested additional initiatives or commentary. The feedback received was assessed by Waikato District Council staff and appropriate amendments were approved by Council's Sustainability and Wellbeing Committee. The revised initiatives are now contained in the tables in these Local Area Blueprints.

### **Tamahere Local Area Blueprint**

The Tamahere Community Committee responded to the survey released in 2023 with a in-depth and independent review of their Local Area Blueprint. This resulted in Tamahere Community Committee developing their own additional Local Area Blueprint initiatives. Council considered and adopted the Local Area Blueprint initiatives as an addendum. Waikato District Council staff and Urbanismplus were not involved in the development of the additional Local Area Blueprint initiatives developed by the Tamahere Community Committee.

## **Tauwhare Local Area Blueprint**

Prior to the 2023 review, the Tauwhare community did not have a Local Area Blueprint. Regardless of not having an existing Local Area Blueprint, the Tauwhare Community Committee submitted an independent table of Local Area Blueprint initiatives. The Tauwhare Community Committee noted that they brainstormed and prioritised issues for including in their Local Area Blueprint in February 2023. A community consultation meeting with the wider community was held in May 2023. Council considered and adopted the Local Area Blueprint initiatives developed solely by the Tauwhare Community Committee. Waikato District Council staff and Urbanismplus were not involved in the development of the Tauwhare Local Area Blueprint.



ABOVE FIG. 1-1: The Community Hub at Sunset Beach where the Port Waikato public sessions were held.



ABOVE FIG. 1-2: The Gordonton Hall where the Gordonton public sessions were held.

#### 4.14 RAGLAN

### **Snapshot**

**Population:** 4,076 (2023 estimate), with growth projected to reach 5,750 by 2060.

**Location:** Raglan is located on the West Coast of the Waikato District at the Whaingaroa Harbour, and is accessed by SH23.

#### **Consultation feedback**

During consultation sessions the following key issues and ideas for Raglan were put forward:

- → Raglan's strong unique identity should be built upon and celebrated.
- → There are a great number of environmental community initiatives being carried out. These need support and could be applied in other parts of the district (e.g. zero-waste).
- → Raglan's strong Maori culture should be supported.
- → There are affordability problems due to tourism driving up the cost of living. Initiatives to improve this should be supported.
- → Social programmes supporting disadvantaged youth and elderly are needed.
- → Youth employment initiatives need to be supported and expanded.
- → More community spaces are needed within the town centre. The old surgery building in Wi Neera Street offers an opportunity.
- Consolidating sports facilities should be considered.
- → There are many small home-based businesses, based on lifestyle choice. These businesses should be supported with infrastructure as growth in this sector offers an economic opportunity.

- → Tourism generates a lot of revenue, but the town's economy should rely on more than tourism.
- The negative side effects of tourism (lack of affordability, services not coping at peak time) should be addressed.
- → The network of walking and cycling connections should be expanded.
- → There are several traffic safety issues, including around the Raglan Area School and the Greenslade Road intersection with SH23.
- → Parking in the town centre should be looked at.
- → There is a desire for a better bus service to support commuters.
- → The community is rich in initiatives and there is a strong desire for making decisions around the development of the town locally.

Refer to **Appendix A** for a comprehensive documentation of the consultation feedback.

## **Top priority initiatives**

The top priority initiatives for Raglan include:

- → Building a strong identity for the town.
- → Supporting Raglan Naturally in their prioritised local initiatives such as local food production, energy self sufficiency, alternatives to weed spraying, GE free approaches and education regarding climate change.
- → Partnering with Raglan Naturally in respect to planning processes.

Refer to the table overleaf for more detail.



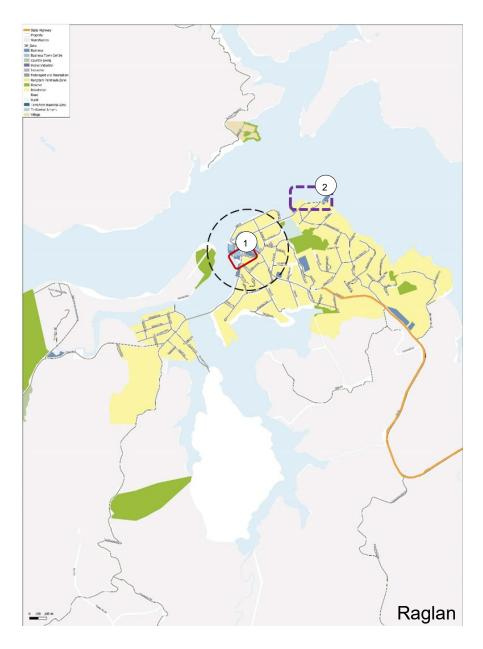




## **Proposed initiatives for Raglan**

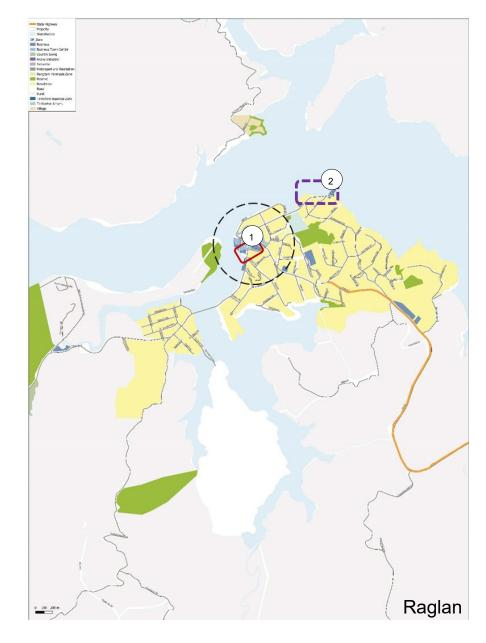
Theme	NO.	Action	Priority
Identity	RA1.1	Build on the strong identity of Raglan based on the unique qualities of the local area (refer to DW1.2 to 1.4). Consider nature, regeneration, environmental initiatives, the arts, and surfing.	Тор
Nature	RA2.1	Support Raglan Naturally in their prioritised local initiatives such as local food production, energy self sufficiency, alternatives to weed spraying, GE free approaches and education regarding climate change.	Тор
	RA2.2	Support community in Zero Waste initiatives, spread learning across the district.	Very high
lwi	RA3.1	Support a strong Maaori culture, including education on the Treaty of Waitangi, respecting tangata whenua, and creating Te Reo signage (refer to DW3.3).	High
Communities	RA4.1	Extend free wi-fi around the library and i-site.	Medium
	RA4.2	Support the Whaingaroa Raglan Affordability Project.	High
	RA4.3	Support entities undertaking youth social initiatives.	High
	RA4.4	Support the development of a community hub for locals, youth skills, cultural, health and wellbeing and environmental exchange (OMG Tech). Consider the Wi Neera Street old surgery' building (1) as an option.	Medium
	RA4.5	Investigate the development of a recreation centre and bringing sports together.	Medium
Economy	RA6.1	Support initiatives by the tech and visitor sectors to address youth unemployment.	Medium
	RA6.2	Promote the formation of a business hub for high tech promotion and exchange.	Medium

continued overleaf



## **Proposed initiatives for Raglan**

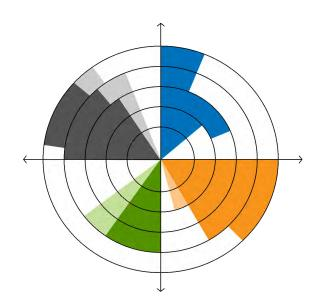
Theme	NO.	Initiatives	Priority
	RA6.3	Consider how to support the community in creating additional and sustaining existing local jobs in tourism. Consider a bed tax to compensate for increased waste and to support housing affordability initiatives.	Medium
	RA6.4	Investigate opportunities for short-stay courses.	Medium
	RA6.5	Identify if, how much, and where, possible additional employment land for development is needed beyond the zoning in the Proposed District Plan.	High
Transport	RA7.1	Extend walking and cycling network, including to Whale Bay.	Very high
	RA7.2	Improve traffic safety around the school.	Medium
	RA7.3	Develop a parking strategy.	Тор
Governance	RA9.1	Investigate whether Harbour Board income is used locally (2).	Medium
	RA9.2	Partner with Raglan Naturally in respect to planning processes.	Тор



## A13 RAGLAN

TRANSPORT	GROWTH	COMMUNITY/ SOCIAL	TOWN CENTRE	EMPLOYMENT	ENVIRONMENT	CULTURAL
Bypass to Rangitahi	Sea level rise	Isolation for the elderly, elderly moving out	Wharf area developed for everybody, winter and summer, needs management and able to be used by all	Employment for youth, entry level	Recycling	Embrace history
Bike trail and walkway to Whale Bay	Define character areas	Avoid gentrification, minority groups having to leave	Bank in town	Training and skills development	Environmental issues that need to be addressed	The diversity of the community is an opportunity
Two-way bridge	Affordable housing - guidelines for AirBnB (poor balance between permanent and visitors)	Need more education	Parking regulation	Businesses want to set up here	Encouraging self- sufficiency in power and local food production	Include signs in Te Reo, TOW education
Access into Raglan - Greenslade Rd is a dangerous corner	Plan growth, how much and where, currently poor planning	Need a youth hub	Parking by the wharf	Tourism	Spray-free - alternative	Support a strong Maori culture
Safety around schools	Areas under special character	Improve social capital	Narrow streets	There is diversity in skills in the area - new businesses	Food / seed and tool banks, building resilience	Respect Tangata Whenua
Traffic problems especially on market days	Different energy codes and building codes for new development	How to integrate new people into the community culture 'about the way things are done in Raglan'	Re-use heritage buildings	High retail rates - money off tourists	Waste as a resource	Cultural Centre
More cycling opportunities	Sewerage and stormwater infrastructure needs improving	Consult with community before making changes in town, DP is complicated to make a submission, some don't feel comfortable in formal setting (Maori, youth)	Town is vibrant through compactness	Global businesses in Raglan	GE free	
Boardwalks on coast	Speed of growth and poor planning	Sports centre, all sports together in one place	Underground parking (see map)	Not just relying on tourism		
Bridle paths	Concern about Rangitahi development, impact on traffic	Lack of accountability for decisions, Community Board needs more authority	Wi Neera Street area belongs to the public, nothing happening	Hospitality		
Parking issue		Lack of policing and emergency services		Local contracts - jobs to locals		
		Gang patches, youth getting involved		Good wifi is needed		
		Lots of the community commute which reduces cohesion		Eco-tourism		
		Co-operative housing		Un-affordable commercial property		
		Inequality, social housing needed, iwi partnerships				
		Living wage Lack of venues				

## **B13 RAGLAN**



	Existing	Ready potential
Health and wellbeing	<ul> <li>Education - various options covering a wide age and skill level. Early childhood (many available), kura kaupapa, primary, kohanga reo (Kokiri centre - needs support), marae based, adult education, Maori immersion, gardening programme</li> <li>Daycare (many available)</li> <li>Plunket</li> <li>Health and mental health - natural healthcare, retreats (including Bryant home - fragile mums retreat), fitness, West Coast Health, Community House, approximately 6 GPs, practice nurses, rest home with hospital facilities, lacking mental health support - usually sourced outside of Raglan,</li> <li>Emergency services, safety and security - ambulance (Mon-Fri, not after-hours), coastguard, policing is not every night, and increased over summer, neighbourhood support, community night patrol, Maori wardens (not so visible now), no court. Increased issues with safety over summer, and issues with gangs.</li> <li>Spiritual - many churches and spaces for a wide range of beliefs, and catering for all ages.</li> <li>Housing - wide range, but affordability issues increasing with rising land and house prices (particularly for elderly, low decile, young families) Small residential in town, lifestyle properties, papakainga, tiny houses, Stuart St housing for the elderly, holiday homes, Airbnb rentals, empty homes.</li> </ul>	More papakainga housing to be constructed
Leisure and recreation	<ul> <li>Passive/active recreation - wide range of sports available, with clubs/teams</li> <li>Natural environment, reserves, and beach for outdoor recreation</li> <li>Specialist facilities - Golf course, soccer fields, bmx track and skate park, mountain bike trails, rugby club, tennis courts, bowling club, school facilities, playgrounds</li> <li>No dedicated multisports facility</li> <li>Campground</li> <li>Many galleries, arts trail, Raglan Arts facility and Raglan Arts Council, market, museum</li> <li>Youth movement</li> <li>Exercise and craft groups (but no dedicated space)</li> <li>Raglan Town Hall</li> </ul>	Theatre being built - a clay shed for performing arts
Accessibility	Well connected to Hamilton by road, with public bus services available     Challenges around topography, needs around understanding disability, traffic safety, and improved footpaths and cycling infrastructure     Active and involved community, with community groups such as Raglan Naturally     Events well attended     Affordability - financial issues lead to some community members unable to attend and participate in some activities	
Sense of community	<ul> <li>Strong base for the sense of community, but stronger connections required.</li> <li>Diverse community</li> <li>Two active marae. Tangata whenua and heritage of national significance</li> <li>Strong environmental focus</li> <li>Challenges - tension with tourism, iwi feeling left out of growing community, isolation of youth and elderly, high percentage of high needs people, poverty, mental health issues (depression, suicide, addiction)</li> </ul>	