EXECUTIVE SUMMARY

The Waikato District Council commissioned the development of a Blueprint for the district. The Blueprint was developed and delivered through a series of intensive consultation and Inquiry-By-Design workshops between July and November 2018.

The aim of the Blueprint is to provide a high-level 'spatial picture' of how the district could progress over the next 30 years, address the community's social, economic and environmental needs, and respond to its regional context.

The Blueprint will provide the Waikato District Council with an effective and legible tool to move from vision to strategy, and from strategy to action by setting out specific, prioritised initiatives at the district and local level.

District Blueprint 2019 Vision

The Waikato District Blueprint works to achieve the overall vision established by the Council for the district:

"Liveable, Thriving and Connected Communities / He noohanga aahuru, he iwi whai ora, he hapori tuuhono tahi".

District Blueprint 2019 themes

To achieve the vision and respond to the opportunities identified through the process, nine district-wide themes were developed. Each theme has a series of associated of initiatives. The nine themes are as follows:

1. Identity: create a world class Waikato River

- corridor identity and strengthen Raglan's local character.
- Nature: protect the natural environment with revegetated biodiversity links and clean waterways.
- 3. **Iwi**: build on the Joint Management Agreements and other agreements, celebrate Maaori culture, and promote the use of Te Reo.
- Communities: strengthen, enable and connect local communities and citizens, and support those most in need.
- 5. **Growth**: direct cohesive growth outcomes which support all community needs.
- Economy: support the rural and urban economy, and attract more visitors, entrepreneurs, and employment uses.
- 7. **Transport**: leverage value off accessibility, help those disadvantaged by a lack of transport options, prepare for future passenger rail.
- 8. **Infrastructure**: develop and maintain efficient infrastructure that is environmentally clean and will serve the community well into the future.
- Governance: devolve some decision making, and engage more effectively at community and Hapuu level.

Local Area Blueprints 2019

In addition to the nine district-wide themes and related initiatives, 15 Local Area Blueprints have been developed. These focus on initiatives, also arranged under the nine themes, that address the specific needs of each settlement within the district.

The comprehensive list of initiatives for each place is included in **Section 4** of this report. The following are examples of initiatives for each local area:

- → Tuakau: town centre improvements and review of industrial land provision.
- → Pookeno: town centre strategy that covers retail,

- community and employment needs.
- → **Mercer**: village centre development and community facilities.
- → Meremere: social and employment initiatives.
- → Te Kauwhata and Rangiriri: town centre development, school move and integrated growth approach.
- → Ohinewai: lifestyle character protection, support the school, and integrated approach, should industrial uses occur.
- → Huntly: employment and youth initiatives, with town centre improvements after revocation of SH1.
- → **Taupiri**: village centre improvements, and new industrial and commercial land provision.
- → Ngaaruawaahia: community and employment initiatives, town centre and wider amenity enhancements
- → **Horotiu**: town centre development, and new industrial and commercial land provision.
- → Te Kowhai: village centre connections, and walking and biodiversity link with the Waipa River.
- → Whatawhata: resolve the SH roundabout, additional commercial land and community facilities.
- → Raglan: town centre and wider amenity enhancements, social and employment initiatives.
- → **Tamahere**: walking, cycling, and biodiversity links, and zero waste initiatives.
- → **Matangi**: village centre improvements and commercial land provision.

Port Waikato and Gordonton Local Area Blueprint 2022

The Port Waikato and Gordonton Local Area Blueprints are an addition to the Waikato District Blueprint completed in 2019, which has been endorsed by the Council and is being implemented.

Port Waikato and Gordonton Local Area Blueprint process

In 2021 the Council identified the need to expand the Blueprint by adding two more Local Area Blueprints, one for Port Waikato and one for Gordonton. The process to develop the Local Area Blueprints has consisted of the following stages:

- → Input gathering in December 2021 May 2022
- → Prioritisation in May 2022 June 2022
- → Decision making and documentation in July 2022 August 2022.

Port Waikato and Gordonton Local Area Blueprint outcomes

The vision and key initiatives for each of these local areas are outlined below. Initiatives marked as 'Continuation initiatives' are those that are already planned or currently being undertaken and funded, and are identified by the community as strategically important.

Port Waikato

A place with a rich history and natural beauty where the community is provided for and visitors are welcomed

Continuation initiatives for Port Waikato:

→ Continue the erosion / resilience planning project, including regular clean-ups of debris,

- and provide ongoing clarity on what is being done.
- → Continue the planned construction and / or upgrades of playgrounds at Cobourne Reserve, Maraetai Bay, and Cordyline Road / Phillips Reserve.
- Continue to maintain the entry road into Port Waikato in light of erosion and subsidence.
- Continue the public toilet upgrade and relocation at Sunset Beach.

Top initiatives for Port Waikato:

- → Undertake a public realm upgrade at the wharf area to make a gateway statement and address the lack of gathering space.
- Erect signage to mark and explain the history and cultural significance of areas and features to mana whenua.
- → Improve road safety in response to speeding and antisocial behaviour on roads, the beach, and in the dunes.
- → Improve stormwater management and especially address drainage issues along Maunsell and Centreway Roads.

Gordonton

A compact satellite village with its own unique identity where a close-knit community welcomes visitors

Continuation initiatives for Gordonton:

→ Continue to redevelop Hukanui Park with a playground, seating and possible other recreation facilities, while ensuring the history of the heritage buildings in and around the park is celebrated, as well as iwi cultural aspects, considering local reserve status, infrastructure

- limitations, and Building Code requirements.
- → Continue with plans to improve the amenity of Gordonton Road as part of the revocation, including:
 - Lower speed limit, possibly extending from the Peach Road intersection to Hukanui Marae.
 - Improved visibility for traffic exiting Woodlands Road.
 - More and safer crossings and connections for pedestrians and cyclists.
 - Possibly a shared path from the Piako Road intersection to Hukanui Marae.
 - Improved safety conditions at the island at the north-western village entrance.
 - Visual quality improvements.
 - Beautification of both entrances to the village and improve welcoming signage.
- → Continue with the upgrade of College Drive with footpaths and lighting, and provide a timeframe for these works.

Top initiatives for Gordonton:

- → Facilitate the re-establishment of the markets, including the facilitation of organisational arrangements and the provision of infrastructure to accommodate traffic and parking.
- → Identify if, how much, and where, possible additional residential and commercial land beyond the existing zoning could be located and what this means for infrastructure and the role and design of Gordonton Road.

SECTION 1 - INTRODUCTION

1.1 PROJECT BACKGROUND

The Waikato District Council commissioned Urbanismplus to develop a Blueprint for the Waikato District. This was delivered through a series of intensive consultation and Inquiry-By-Design workshops.

Waikato District Context

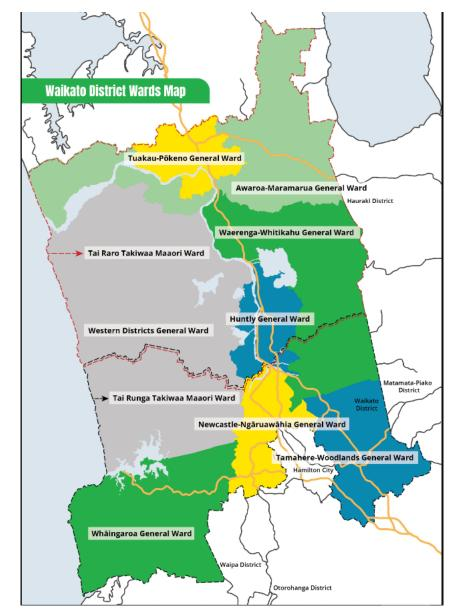
The Waikato District is made up of mainly small settlements surrounded by rural land which is used for a variety of productive and conservation purposes. The wider district has been divided into 10 wards for local governance purposes, refer to **Figure 1-1**.

With Auckland to the north and Hamilton and Tauranga to the south and east, the district plays an increasingly significant role nationally as well as locally. Settlements are generally located in a linear sequence, following State Highway 1 which connects the wider sub region.

The significant Waikato and Waipa Rivers are significant rivers which form a strong part of the district's character. Further contributing to this are the unique western coastline and strong tangata whenua presence.

1.2 PROJECT PURPOSE

The aim of the Blueprint project is to provide a high-level 'spatial picture' of how the district could progress over the next 30 years, address the community's social, economic and environmental needs, and respond to its regional context. The work includes addressing local conditions and more immediate needs.



RIGHT FIG. 1-1: Waikato District

1.3 PROJECT OUTPUTS: DISTRICT BLUEPRINT

The project output is a Blueprint for the Waikato District. The Blueprint provides the Council with an effective and legible tool to move from vision to strategy, and from strategy to action.

The Blueprint is a conduit between Council strategies, policies and plans, and places them in an integrated, spatial context.

In addition, the Blueprint aims to provide:

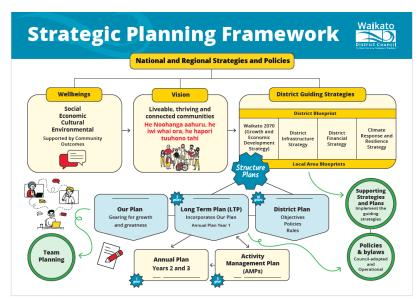
- → Clarity: of direction and certainty for the Council, the community, and the private sector.
- → Integration: of different disciplines (e.g. transport, environmental, community services, urban design, etc.) to achieve enhanced gains.
- → Alignment: between policy and planning directions, and infrastructure investment priorities.

1.4 STATUS OF THE BLUEPRINT

The District Blueprint is one of the district's guiding strategies. It contains proposals for the implementation of the Council's Vision: "Liveable, Thriving and Connected Communities / He noohanga aahuru, he iwi whai ora, he hapori tuuhono tahi".

The status of the Blueprint within the strategic planning framework is diagrammatically depicted in **Figure 1-2**. It informs the district's four key strategies, including its Development / Growth Strategy, Economic Development Strategy, Infrastructure Strategy, and Financial Strategy. These strategies contain more specific information on their respective topic.

The Local Area Blueprints provide place-specific proposals that form part of the District Blueprint. Together with the other guiding strategies indicated, the Blueprint will inform the Long Term Plan, Annual Plan, and District Plan. Most of the proposals in the Blueprint are dependent on the funding decisions in the next Long Term Plan (LTP) or LTP amendment as well as changes to the District Plan.



ABOVE FIG. 1-2: Status of the Blueprint within the strategic planning framework

Councillor commitment

The Blueprint production is a Council-led process. The outcome will be adopted by the Council and therefore recognised as a legitimate planning document, and part of the Strategic Planning Framework. Funding for the process and towards achievement of its outcomes will be allocated through the Long Term Plan.

Commitment to ongoing community engagement and input

Waikato District Council (WDC) has philosophically committed to meaningful engagement with the community, evidenced by the fact that it is one of first councils to prepare an Engagement Strategy. A dedicated team, committed to engagement, ensures the process of working with the community is 'business as usual'.

The engagement strategy will be included as a key work stream in the Council's Project Management Framework. It will form an integrated part of the way the Council will plan for, and manage, projects going forward.

SECTION 2 - PROJECT PROCESS

2.1 WAIKATO BLUEPRINT 2019 WORKSHOPS

The Waikato Blueprint process commenced in July 2018 with councillor and staff sessions to set the scope for and direction of the project. Local Area Blueprint (LAB) workshops where held in August and October, and the district-wide workshop in November 2018.

Local area workshops

The LAB workshops were held first, in order to inform the district-wide workshop. The LABs investigated specific local needs and constraints including land use, transport, environmental and open space, and other infrastructure. A number of towns and villages were covered over ten workshop sessions, attended by approximately 400 members of the public, with each entailing the following activities:

- → Visiting the location.
- → Meeting the community board and / or community committees.
- → Facilitating an evening public workshop.
- → A four-hour design session with Council staff, usually on the morning following the public workshop.

The schedule for the LAB workshops was as follows:

→ **Tuakau**: 15 August 2018 at Tuakau Town Hall, with approximately 40 attendees.

- → **Pokeno and Mercer**: 9 August 2018 at Pokeno Town Hall, with approximately 45 attendees.
- → Meremere: 8 August 2018 at Meremere Community Centre, with approximately 15 attendees.
- → Te Kauwhata and Rangiriri: 6 August 2018 at Te Kauwhata Rugby Football Club, with approximately 60 attendees.
- → Ohinewai: 24 October 2018 at Ohinewai Hall, with approximately 26 attendees.
- → Huntly: 7 August 2018 at Huntly Civic Centre, with approximately 50 attendees.
- → Taupiri, Ngaruawahia, and Horotiu: 11 October 2018 at Ngaruawahia War Memorial Hall, with approximately 40 attendees.
- → Te Kowhai and Whatawhata: 10 October 2018 at Te Kowhai Hall, with approximately 26 attendees.
- → **Raglan**: 9 October 2018 at Raglan Town Hall, with approximately 66 attendees.
- → Tamahere and Matangi: 8 October 2018 at Tamahere Model Country School, with approximately 25 attendees representing Tamahere, Matangi, and Newstead.

The public workshops were effective in gaining ideas, setting the tone for the strategy, and gaining support for the process from the public.

For a brief summary of the consultation feedback, refer to **Section 2.2** and to each of the Local Area Blueprints in **Section 4**. A comprehensive overview of the outputs of the public workshops can be found in **Appendix A**.

Following each public workshop, Council staff and the consultant team reviewed the public workshop outcomes and undertook a design exercise, including highlighting areas of commonality and contradiction, and determining possible initiatives.







This work also included analysis of technical constraints and opportunities, and an evaluation of local social wellbeing (summarised in **Appendix B**), which served as a starting point for gaining a better collective understanding of local strengths and weaknesses, opportunities and constraints. The proposed initiatives for each of the LABs are documented in **Section 4** of this report.

District-wide workshop

The district-wide workshop was held on 5 - 9 November 2018 at Waikato-Tainui Endowed College in Hopuhopu. Various consultation sessions, including several with iwi representatives, were held in the period July - November 2018.

The workshop involved developing 'place based' concepts and strategies in response to the identified local area opportunities across the district. It explored the bigger-picture context as well as local urban planning responses. The investigation involved all key discipline areas; cultural, infrastructure, transport, growth / zoning, employment, community / social, environmental, communications, GIS, and governance.

Parts of the workshop were attended by the following stakeholders:

- → Waikato District Council staff (including the leadership teams);
- → Waikato District Councillors;
- → Iwi representatives; and
- → New Zealand Transport Agency, Ministry of Business, Innovation and Employment, Ministry of Social Development, District Health Board, Department of Internal Affairs representatives.

The district-wide Blueprint is summarised in **Section 3** of this report, presenting the core district-wide strategic priorities.

2.2 CONSULTATION FEEDBACK

As explained, public workshops were held in locations across the district. While feedback was place-specific, there were a number of more or less universal responses across the different local areas. When asked, 'what is holding your area back?', the following issues were identified (in no particular order):

- → Not enough jobs and skills;
- → Little ability to make more decisions locally;
- → Waste water service and quality;
- → Not enough growth or, conversely, too much growth;
- → Not benefitting from tourists travelling through;
- → Poor public transport; and
- → Lack of affordable housing.

When asked, 'what is your vision for the area?', the following ideas were brought up (in no particular order):

- → Vibrant and bustling towns and villages that form a network and are complementary;
- → New businesses and employment for youth;
- → Be a tourism destination;
- → A healthy environment with recreation and cycling opportunities;
- → More education and training options; and
- → Improved public transport.

As explained, local area-specific feedback is documented in **Section 4**. A comprehensive overview of the outputs of the public workshops can be found in **Appendix A**.

2.3 POSSIBLE NEXT STEP: STRATEGIC PLANNING FOR CENTRES

It is expected that, following the District and Local Area Blueprint, there will be a need to undertake strategic planning for several centres within the district. District Development Strategy should be revised and provide a framework for this.

These planning exercises would likely include but not be limited to:

- → Location and extents of retail, employment uses and town centre housing;
- → Public space design including streets;
- → Walkability, parking, vehicle circulation and servicing;
- → Town centre management, events and activation; and
- → Biodiversity and water quality initiatives.

2.4 PORT WAIKATO & GORDONTON LOCAL AREA BLUEPRINTS 2022

The process to develop the Port Waikato & Gordonton Local Area Blueprints took place between December 2021 and August 2022 and consisted of the following stages:

- → Input gathering.
- → Prioritisation.
- $\rightarrow\,$ Decision making and documentation.

Input Gathering

This stage consisted of the steps described below.

Public consultation questionnaires

The initial public consultation process took place via online and hard-copy questionnaires made available in the period December 2021 to February 2022. In-person sessions were not held due to Covid-19 restrictions.

Through these questionnaires the Port Waikato and Gordonton communities where invited to indicate the issues that needed addressing and the opportunities to be pursued in the Blueprint process.

Site visits

The WDC project team and consultants visited Port Waikato and Gordonton in February 2022 to investigate place-based issues identified through initial public consultation.

Technical workshops

Technical workshops were held in March 2022. A wide variety of WDC staff representing all relevant technical disciplines met with the consultant team to discuss and clarify the findings from the previous information gathering stages and provide further input on issues to be addressed and ideas to be pursued.

Public consultation sessions

Two public consultation sessions were held in May 2022. On 3 May approximately 50 members of the Port Waikato community and on 5 May approximately 35 members of the Gordonton community attended public workshops, held locally.

During working sessions in groups as well as plenary presentations and discussions the following questions were addressed and tasks carried out:

- → List challenges: What is holding back your town? How can this be fixed?
- → **List opportunities**: What are the biggest opportunities? How can these be realised?
- → Map related initiatives: considering uses, open spaces, the environment, all modes of traffic, cultural ideas, events, management, and other.

Prioritisation

This stage consisted of the steps described below.

Technical workshops

Following the stage of input gathering, all ideas and suggestions were consolidated and categorised by the consultant team. The WDC and consultant team then met again in May 2022 for technical workshops. During these sessions all ideas were verified, discussed and prioritised. In this process all suggested initiatives were checked for their ability to positively transform the local area as well their deliverability. Those initiatives that scored high on both criteria, or that were considered as catalysts or necessary actions to build on, were given a higher priority.

Steering Group discussions

In June 2022 the proposed initiatives and priorities were discussed with the Blueprint Steering Group. Adjustments were made in response to feedback.

Public drop-in sessions

Public drop-in sessions took place on 20 June 2022







in Gordonton and on 21 June 2022 in Port Waikato. Members of the public were invited to indicate their preferred priorities for the initiatives identified.

After this, and based on community feedback received, the project team finalised the draft LABs for Port Waikato and Gordonton.

Decision making and documentation

This stage consisted of the steps described below.

Councillor workshop

The draft LABs were presented to the full Council during a workshop on 18 July 2022. A discussion was held and adjustments agreed.

Documentation

After adjustments, the outcomes of the project were documented and this report produced.

2.5 2023 REVIEW

In 2023, a survey was made available to Local Community Boards/Committees and others to inform Waikato District Council which of the Local Area Blueprint initiatives should be considered in Council's 2024-2034 Long Term Plan, which should not be considered in the Long Term Plan, any amendments required, and suggested additional initiatives or commentary. The feedback received was assessed by Waikato District Council staff and appropriate amendments were approved by Council's Sustainability and Wellbeing Committee. The revised initiatives are now contained in the tables in these Local Area Blueprints.

Tamahere Local Area Blueprint

The Tamahere Community Committee responded to the survey released in 2023 with a in-depth and independent review of their Local Area Blueprint. This resulted in Tamahere Community Committee developing their own additional Local Area Blueprint initiatives. Council considered and adopted the Local Area Blueprint initiatives as an addendum. Waikato District Council staff and Urbanismplus were not involved in the development of the additional Local Area Blueprint initiatives developed by the Tamahere Community Committee.

Tauwhare Local Area Blueprint

Prior to the 2023 review, the Tauwhare community did not have a Local Area Blueprint. Regardless of not having an existing Local Area Blueprint, the Tauwhare Community Committee submitted an independent table of Local Area Blueprint initiatives. The Tauwhare Community Committee noted that they brainstormed and prioritised issues for including in their Local Area Blueprint in February 2023. A community consultation meeting with the wider community was held in May 2023. Council considered and adopted the Local Area Blueprint initiatives developed solely by the Tauwhare Community Committee. Waikato District Council staff and Urbanismplus were not involved in the development of the Tauwhare Local Area Blueprint.



ABOVE FIG. 1-1: The Community Hub at Sunset Beach where the Port Waikato public sessions were held.



ABOVE FIG. 1-2: The Gordonton Hall where the Gordonton public sessions were held.

4.13 WHATAWHATA

Snapshot

Population: 3,509 (2023 estimate), with growth projected to reach approximately 3,550 by 2060. **Location:** Whatawhata is located at the junction of SH23 and SH39, alongside the Waipa River.

Consultation feedback

During consultation sessions the following key issues and ideas for Whatawhata were put forward:

- → The adjacent Waipa River offers an opportunity for recreation and tourism.
- → There are erosion and weed issues along the river banks.
- → There is a strong desire for a meeting place and supporting facilities for the community. Plans are being progressed.
- → The 'rural feel' of the settlement should be retained, even when the place grows.
- → There is a need to consider expansion options for the local school.
- → The sports field complex needs to be expanded.
- → There is a need for public toilets and places for tourists to stop.
- → The town's residential areas are expanding to the west, away from the village centre. Connectivity (footpaths or even an additional bridge) should be improved.
- → The SH23 / SH39 intersection causes safety issues and is often congested. NZTA is looking into a solution, likely involving a roundabout.
- → The town has waste water capacity issues.

Refer to **Appendix A** for a comprehensive documentation of the consultation feedback.

Top priority initiatives

The top priority initiatives for Whatawhata include:

- → Building a strong identity for the town.
- → Supporting the process to create a meeting space ('Our Place').
- → Expanding the sports fields to meet increasing recreational needs. Consider the inclusion of public toilets.
- → Supporting NZTA discussions to deliver the roundabout to resolve safety and congestion.
- → Extending local footpaths to connect new residential areas to the village centre.

Refer to the table overleaf for more detail.



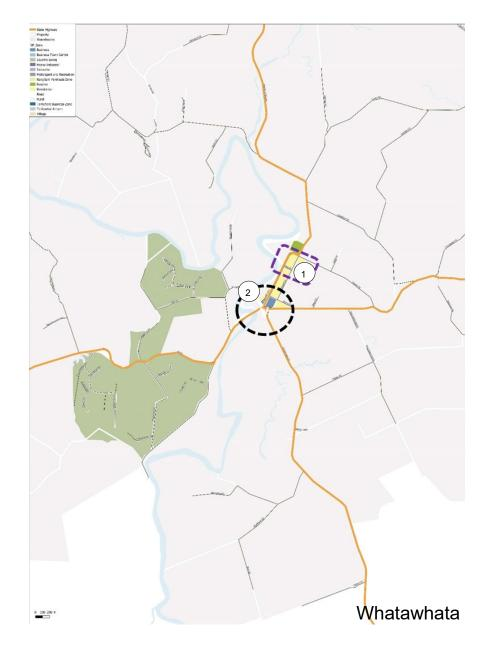




Proposed initiatives for Whatawhata

Theme	NO.	Action	Priority
Identity	WW1.1	Build a strong identity based on the river corridor, and the unique qualities of the local area (refer to DW1.1 to 1.4). For Whatawhata, consider the village as a service centre for the rural periphery and local marae.	Тор
Nature	WW2.1	Address river bank weeds and erosion issues.	
Communities	WW4.1	Support the process to create a meeting space ('Our Place').	Тор
	WW4.2	Facilitate an investigation into the options for expanding the School. Consider expansion towards the east (1).	Medium
	WW4.3	Create public picnic areas with BBQ facilities.	High
Economy	WW6.1	Identify if, how much, and where, possible additional employment land for office development is needed beyond the zoning in the Proposed District Plan.	High
	WW6.2	Identify if, how much, and where, possible additional employment land for retail development is needed beyond the zoning in the Proposed District Plan.	Very high
Transport	WW7.1	Support NZTA discussions to deliver the roundabout to resolve congestion and safety concerns (2).	Тор
	WW7.2	Extend local footpaths to connect new residential areas to the village centre.	Тор
	WW7.3	Investigate reinstating the Makarini Road bridge across the Waipa to improve connectivity between the village centre and residential expansion areas to the west.	Low
	WW7.4	Create public river access to the west of the village centre.	High
Infrastructure	WW8.1	Consider constructing new facilities as part of the proposed sports fields expansion (WW4.3).	Medium

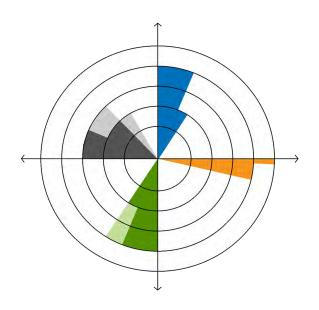
Refer to the proposed District-wide actions related to public transport and waste water and water infrastructure upgrades for Whatawhata.



A12 WHATAWHATA

TRANSPORT	GROWTH	COMMUNITY/ SOCIAL	TOWN CENTRE	EMPLOYMENT	ENVIRONMENT	CULTURAL
SH and intersection - congestion and pedestrian issues	Developing away from town on Raglan side	River access - jewel in the crown' - want access but lower priority	Not supported by growth location	Whatawhata was centre for Tainui education historically	River erosion	Significant heritage
No walkways but lots of road reserves, connect communities	Retain rural character and lifestyle	Lack of community land and facilities, small park at Awatea. Contributions for years but not enough facilities for Whatawhata (library, medical?)		Opportunities for employment lost through lack of optimisation of land around SH23/SH39 intersection	Weeds, privet along river	
Congestion - roundabout needed		Schools - classrooms growing				
		No public toilets				
		Walkways and BBQ areas				
		Expand playing fields				

B12 WHATAWHATA



	Existing	Ready potential
Health and wellbeing	 Primary school (Year 1-8) Childcare (also services Raglan through commuter use to/from Hamilton) Many services accessed nearby in Hamilton Lack doctor Church Housing - older housing stock in the village, new large lot countryside living, two marae Employment - school, ITM, local shops (cafes, petrol station) 	Plans for new meeting space have traction
Leisure and recreation	 Tennis courts, golf course, rugby club (widely utilised through marae connections) Various fitness and recreational groups, but lack of recreational facilities makes them hard to run, promote, and find venues Te Araroa trail runs through Whatawhata on SH23 Dog exercise park Pick your own berry farm attraction 	More shops and employment uses
Accessibility	 Congestion, severance and safety issues due to the intersection of SH23 and SH39 Public bus service provides connection to several locations No footpaths or cycle paths connecting outer suburbs Affordability issues - wide demographic range 	
Sense of community	 Strong identity and history History celebrated inside community, comes from outside through whakapapa Cultural and economic divide (diverse range) Two marae: Omaero, and Te Papaorotu 	