Appendix A – Revised Illustrative Masterplan, Structure Plans and Zoning Plan







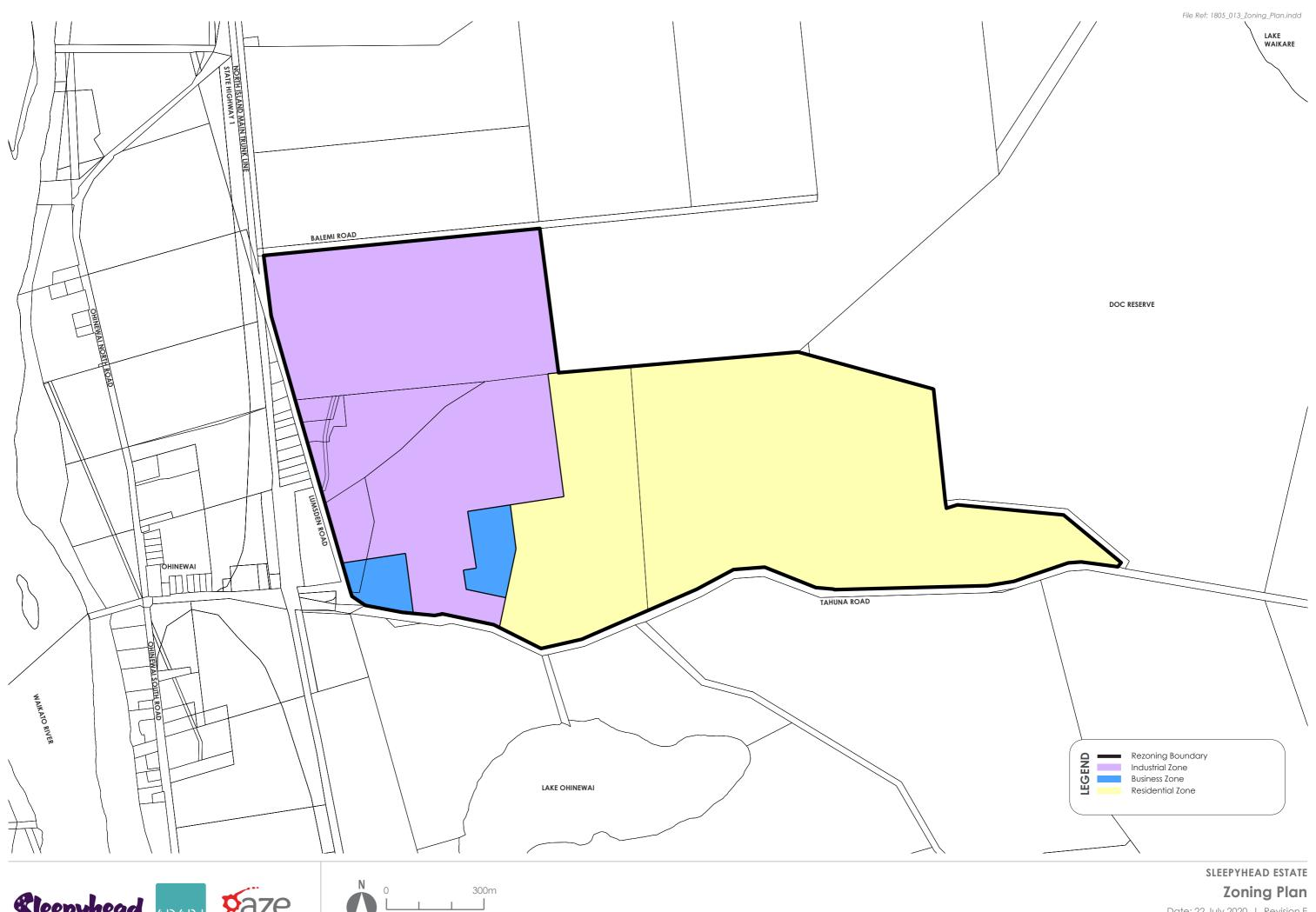




ACILITATE	14.	POTENTIAL PLAZA AND NORTH FACING OUTDOOR SFATING ONTO OPEN SPACE
	1.5	
REA	15.	POTENTIAL FUTURE ROAD ACCESS IF ADJOINING FARM IS
ACTORY WITH		DEVELOPED
	16.	CORNER SHOP WITH PLAYGROUND / COMMUNITY
Ý		ACTIVITY NODE
) AND		COMMUNITY SPORTS FIELDS, SKATE PARK AND CARPARK
	18.	MARKET GARDEN AND PROCESSING AREA / CAFE
TRIAL AREAS	19.	POTENTIAL SHARED PATH CONNECTIONS INTO DOC
A		RESERVE
	20.	ORCHARD / BEE HIVES AND PROCESSING AREA
BRIDGE TO	21.	ROUNDABOUT / FUTURE CONNECTION SOUTH IF REQUIRED
NT TBC)	22.	FULL MOVEMENTS INTERSECTION
	23.	LEFT IN / LEFT OUT INTERSECTION
STOPS	24.	POTENTIAL REINSTATEMENT OF HISTORIC TRAIN STATION
) SCREEN		AND POSSIBLE RAIL SERVICE TO AUCKLAND / HAMILTON
	25.	TRANSFORMER STATION LOCATION
VITH LANEWAY		OPPORTUNITY FOR MANA WHENUA GATEWAY ARTWORK
0M ² GFA)	20.	
0.00		

SLEEPYHEAD ESTATE Illustrative Masterplan

Date: 27 July 2020 | Revision O Drawing Number: 1805_018 Plan prepared by Adapt Studio Ltd for Gaze Property Solutions

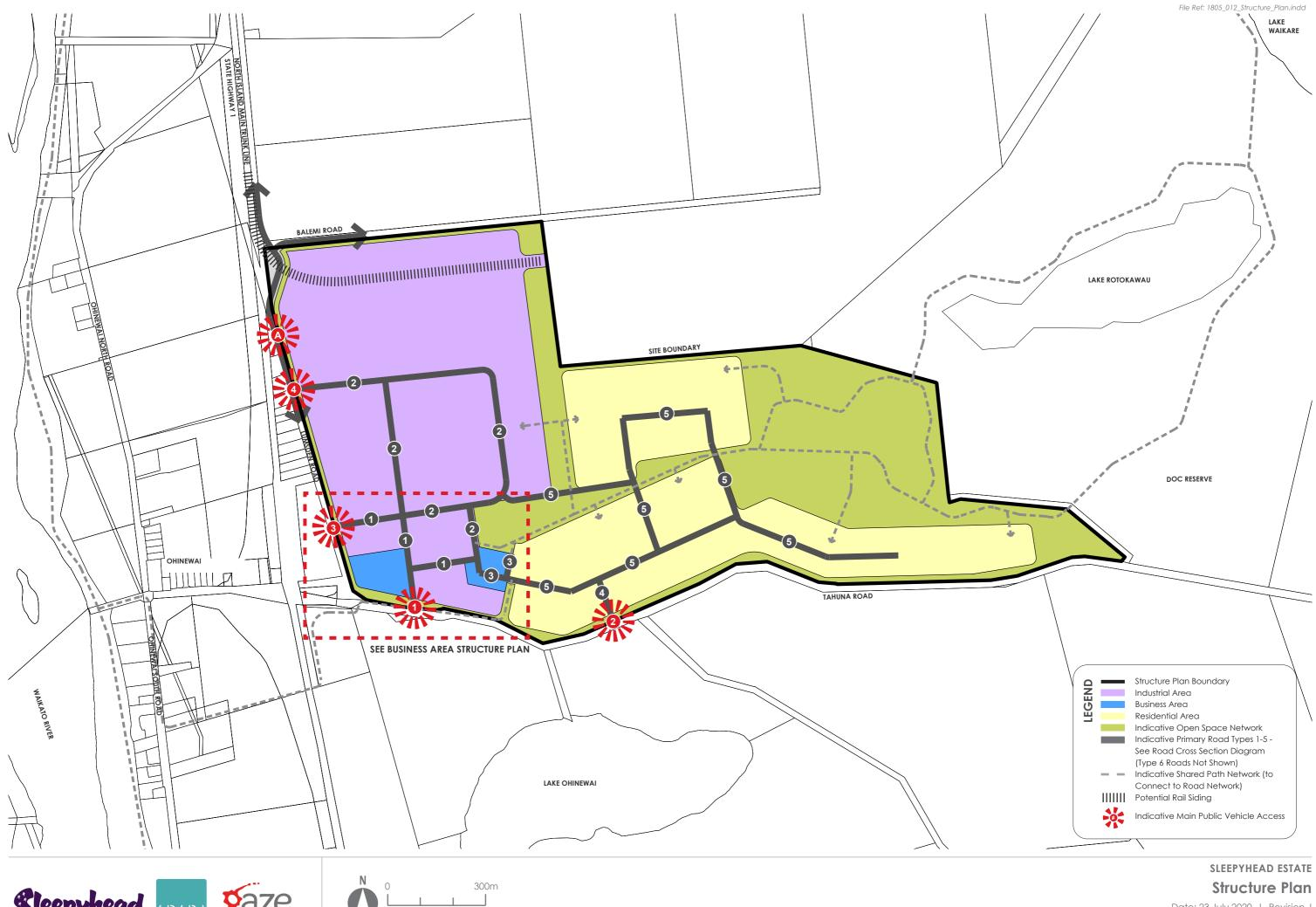






Zoning Plan

Date: 22 July 2020 | Revision E Drawing Number: 1805_013 Plan prepared by Adapt Studio Ltd





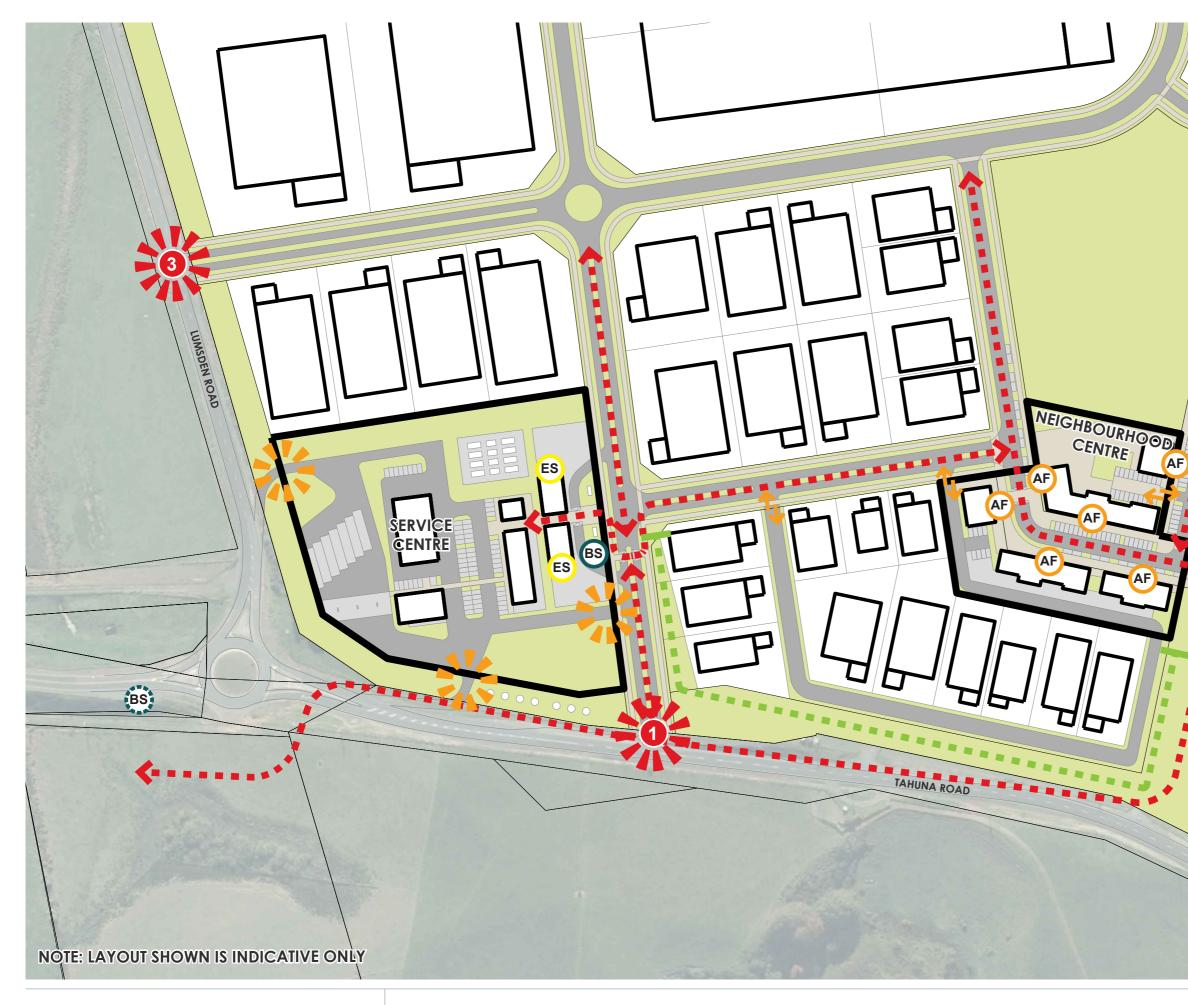


0

1:10,000 @ A3

Structure Plan

Date: 23 July 2020 | Revision J Drawing Number: 1805_012a Plan prepared by Adapt Studio Ltd







U

E

Indicative Shared Path Network Screen Planting (Min 3m Wide) Indicative Carpark / Loading Area / Laneway Access Location Active Frontage BS. Indicative Interim Bus Stop BS Indicative Bus Stops Indicative Emergency Service Buildings ES Indicative Main Public Vehicle Access Service Centre Vehicle Entry / Exit -Need For And Location To Be Assessed At Resource Consent Stage

LEGEND

1

AF

 \Box

SLEEPYHEAD ESTATE **Business Area Structure Plan**

Date: 27 July 2020 | Revision E Drawing Number: 1805_012b Plan prepared by Adapt Studio Ltd