



## RAGLAN DEVELOPING A CHARACTER BASED URBAN FRAMEWORK

**ANNEXURE B** EVIDENCE OF J.D LUNDAY FOR RANGITAHI LTD

FEBRUARY 2021

### **RAGLAN CHARACTER**



Essence and Character:

- » A Seaside Town
- » World Famous
- » Casual
- » Eclectic
- » Green
- » Strong Sense of Place

### **RAGLAN THREAT**

- The eastern approach to Raglan is
  being changed by ad hoc
  development and infill
- The existing Town needs strong
  Guidelines that ensure
  development within the town
  contributes to character
- » The natural expansion is to the south and west
- Raglan needs spatial planning to support good growth outcomes

#### **RESPONDING TO DEVELOPMENT PRESSURE**

If the distinct qualities of Raglan are not enhanced and reinforced, Raglan could easily degrade to "anywhere" suburbia.





# THERE IS AN OPPORTUNITY TO ENSURE THAT GROWTH IN RAGLAN ALSO MAINTAINS ITS CHARACTER AND QUALITIES

#### DEVELOPMENT RESPONSES MUST PROMOTE THE ENVIRONMENT, ITS HERITAGE AND SUPPORT THE CHARACTER OF RAGLAN BY PROVIDING:

- » A settlement pattern that is responsive to the natural environment
- » Focus on community orientated nodes with distinct identity
- » A settlement form that provides for a variety of living opportunities
- » Commit to ecological restoration and support for natural systems
- » Recognise cultural values
- » Provide for multi-modal connectivity including recreational access
- » Provide a critical mass to support small scale commercial activity
- » Provide tourist activities in support of the town
- » Create a strong character and sense of place

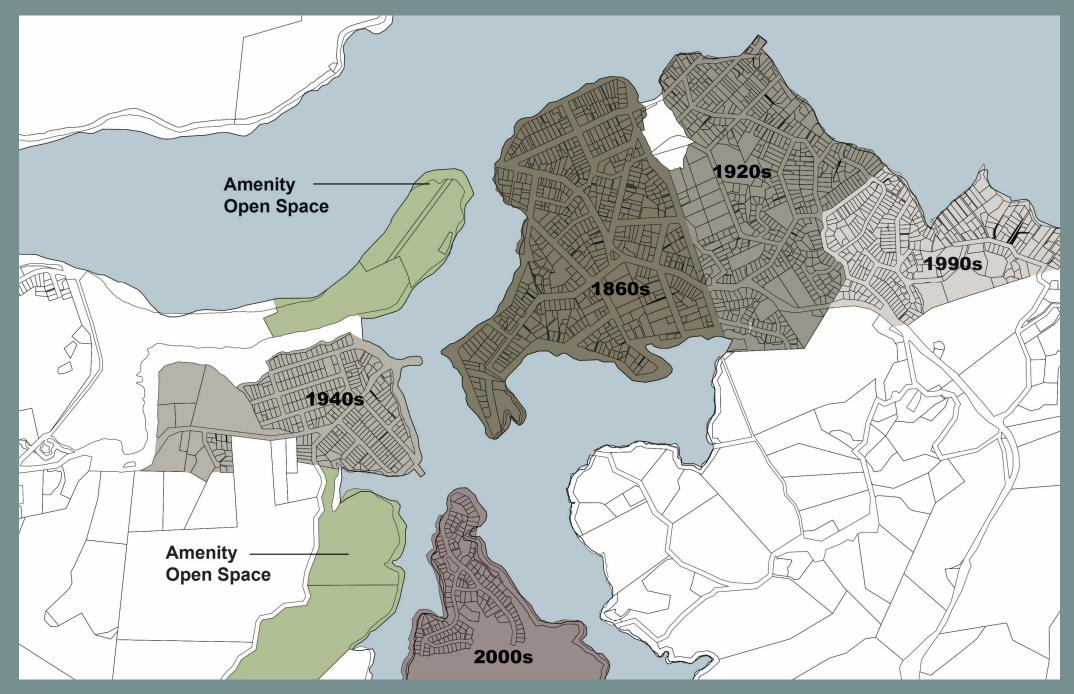
#### THIS HAS BEEN DEMONSTRATED IN THE RANGITAHI PENINSULA PLAN CHANGE

#### WHERE CAN GROWTH GO?

RAGLAN COASTAL TOWN

By starting with assessing landform, the existing characteristics of Raglan, topography, natural defendable catchments and accessibility to services and amenity - a new **Rationale for Growth** can be established.

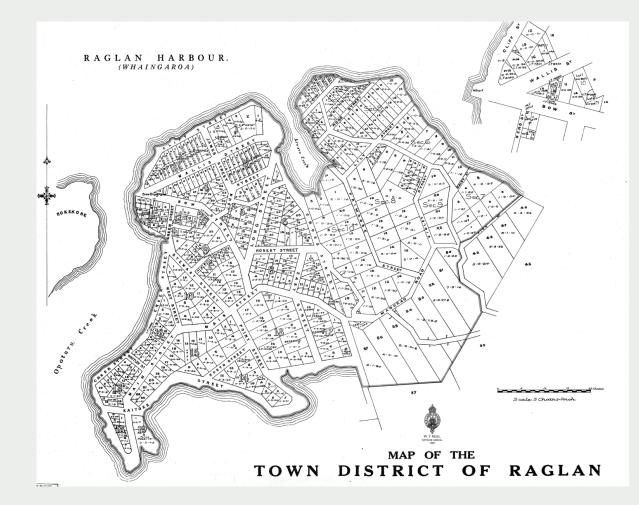




### What Created Place


### RAGLAN WAS A PLANNED SETTLEMENT

- » Raglan was a planned Town
- » The town has a well-connected street pattern with density towards its waterfront and centre, tapering off to the edges
- » Raglan deserves a town wide spatial plan to manage future urban growth



### **GROWTH RESPONSIVE TO CHARACTER**

- » Maintain a clearly defined core of urban settlement that retains the established desirable character of the Raglan coastal settlement;
- » Support the urban core with managed residential growth that enhances environmental values particularly harbour water quality;
- » Actively protect and restore landscape values and natural systems;
- » Site future development in ways that respond to the detailed landscape features / topography;
- » Promote built development that is well integrated with its landscape including through building form, colour and materials;
- » Promote infrastructure including roads cycleways and walkways that provide good recreational and urban growth connectivity and that fit with the form of the landscape



Naturalness

Heritage

Culture







The **Rangitahi Peninsula** is an extensive area of land (in excess of 120ha) that straddles the urban / peri-urban area of the townships inner harbour in close proximity to the western neighbourhoods and golf course. This is a natural extension of the character of Raglan and with appropriate development, complements it.

Rangitahi Peninsula : an exemplar spatial planning approach ragion

### PRINCIPLES FOR GROWTH IN RAGLAN

| 01  | 02   | 03  | 04  | 05   | 06   | 07   | 08                              |
|---|--|---|---|--|--|--|---------------------------------|
| Avoid further<br>ad-hoc<br>fragmentation<br>/ development<br>along the<br>state highway<br>and Raglan's<br>surrounding<br>roading<br>network. | Avoid infill<br>development<br>and buildings<br>of<br>substantially<br>greater height<br>in the<br>established<br>urban area | Provide for<br>urban growth<br>in a managed<br>way that is<br>responsive to<br>landform and<br>a distinctive<br>Raglan<br>character | Facilitate<br>development<br>that results in<br>positive land<br>use change in<br>relation to<br>ecosystem<br>services,<br>native<br>ecological<br>restoration<br>and<br>catchment<br>management. | Maintain rural<br>land use<br>activities to<br>secure a<br>transition<br>from the<br>Township<br>settlement to<br>the rural<br>hinterland. | Incentivise the<br>planting of<br>generous<br>vegetation<br>corridors<br>along riparian<br>and harbour<br>margins. | Incentivise the<br>retirement<br>and<br>revegetation<br>of over steep<br>land. | Protect<br>productive<br>soils. |







DEVELOPING A FRAMEWORK FOR **RAGLAN COASTAL TOWN** > November 2011 51

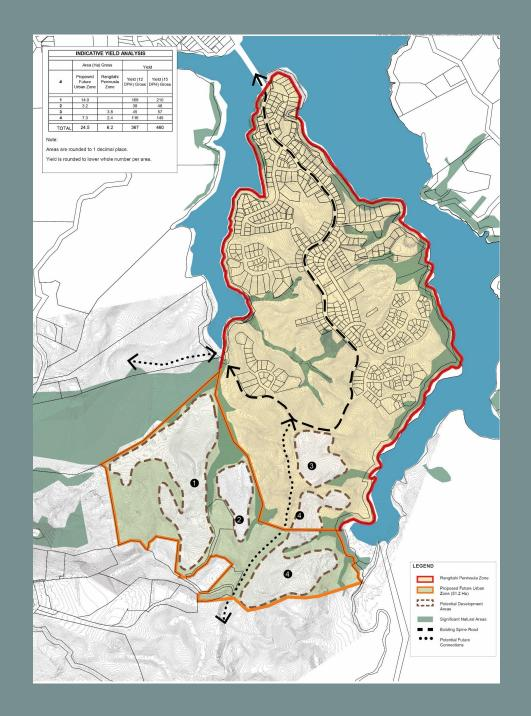
Rangitahi Structure Plan: can absorb many levels of density whilst retaining the character and open space ragian

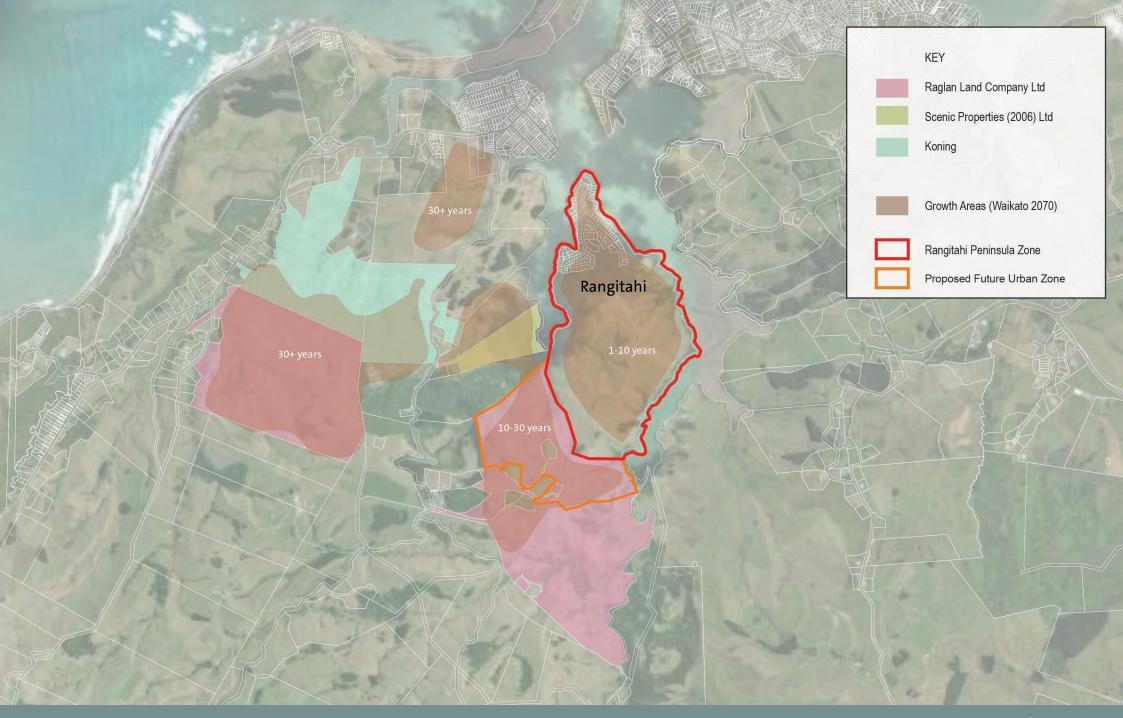












### Raglan Future Growth